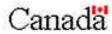




Natural Resources Canada

Canadian Forest Service Ressources naturelles Canada

Service canadien des forêts Northern Forestry Centre Edmonton, Alberta



During the 1974 fire season the Alberta Forest Service, Canadian Forestry Service, and three other federal agencies successfully completed a short-term program of experimental burning in the jack pine forests of northeastern Alberta. A detailed account of the Darwin Lake Project, as it is commonly called, has been published by Quintillio et al. (1977). Two popular articles dealing with the project were also produced (Burbidge and Janz 1974; Fahnestock 1975). Nine plots or units, ranging in size from 1-3 ha, were delineated for burning. Seven experimental fires were eventually conducted and documented over a wide range of weather conditions during a two-week period. The results of the study confirmed the strong relationship that exists between the various aspects of fire behavior and the components of the Canadian Forest Fire Weather Index (FWI) System.

The FWI System consists of six components that account for the effects of fuel moisture and wind on fire behavior (Van Wagner 1987). The three fuel moisture codes are numerical ratings of the moisture content of fine surface litter, loosely compacted duff of moderate depth, and deep compact organic matter represented by the Fine Fuel Moisture Code (FFMC), Duff Moisture Code (DMC), and Drought Code (DC). The three fire behavior indexes, namely, the Initial Spread Index (ISI), Buildup Index (BUI), and Fire Weather Index (FWI) component itself, are intended to represent the rate of fire spread, fuel available for combustion, and frontal fire intensity; their values rise as the fire danger increases.

Several of the 35-mm color slides taken of the Darwin Lake fires have already been used in numerous training courses and other presentations as an instructional aid and interpretive guide to the FWI System. This poster presents a representative photo of each experimental fire and information on the attendant environmental conditions and associated fire behavior characteristics (Plates 1 to 7) in order of increasing FWI. Calculation of the FWI System components is based on the computer program (Van Wagner and Pickett 1985) for the most recent version of the system (Canadian Forestry Service 1984), The descriptions of fire behavior are adapted from Appendix III of the original publication by Quintillio et al. (1977).

The FWI, which combines the ISI and BUI components, is a relative measure of the frontal intensity of a spreading fire. Frontal fire intensity is "the rate of heat energy release per unit time per unit length of fire front" and is synonymous with Byram's (1959) fireline intensity (Merrill and Alexander 1987). Flame size is its main visual manifestation. Numerically, it is equal to the product of the net heat of combustion (18400 kJ/kg has been used here), quantity of fuel consumed in the active flaming front, and rate of fire spread (Byram 1959; Alexander 1982). The recommended SI unit is kilowatt per metre (kW/m). The mathematical relation between the FWI and frontal fire intensity of the experimental fires carried out at Darwin Lake is shown in Graph 1.

A better understanding of the crowning phenomenon in natural forest stands emerged from the Darwin Lake Project. The transition from a surface fire to a crown fire is obviously of great significance to fire managers, since crowning forest fires generally represent a level of fire behavior that precludes direct fire suppression action. The effect of crowning on frontal fire intensity is very pronounced above an FWI of about 25 (Graph 1) because of the increased spread rate resulting from greater exposure to the prevailing wind field and the added crown fuel involvement. The importance of the initial surface fire intensity and presence of ladder fuels on crown fire development (Van Wagner 1977) was especially noticeable in the Unit 4B fire (Plate 8). Below an FWI of around 14-15, fires spread slowly and erratically, consumed little fuel, and showed little inclination to torch or crown.

Frontal fire intensity is a major determinant of certain fire effects (Weber et al. 1987) and the difficulty

of controlling a wildfire. Graph 2 and Table 1 have been prepared as an example of a decision aid for determining the kind(s) of suppression resources that would be most effective in fire containment. The five frontal fire intensity classes and related information presented in Table 1 were determined in part from a review of the literature (e.g., Byram 1959; Van Wagner 1977; Andrews and Rothermel 1982). Graph 2 was constructed on the basis of the relationship shown in Graph 1 and the relevant equations in Van Wagner (1987). Because the chart and guide are based to a large extent on the results of the Darwin Lake Project, they are thus most applicable to similar jack pine stands on level terrain in the northern sections of the boreal forest region of western Canada.

The Darwin Lake Project represents a major milestone in fire management and fire research in Alberta (Kiil et al. 1986). As Fahnestock (1975) noted, "Nobody left Darwin Lake with doubt in his mind that fire behavior correlates well with FWI when the weather elements are measured close to the fire."



Experimental Fire: Unit 1 Date: July 23

Fire Weather Observations

26.5°C
48%
6.3 km/h
2

FWI System Fire Behavior Indexes

Initial Spread Index (ISI)
Buildup Index (BUI)
Fire Weather Index (FWI)

FWI System Fuel Moisture Codes

6.5°C	Fine Fuel Moisture Code (FFMC)	88.7
48%	Duff Moisture Code (DMC)	15
km/h	Drought Code (DC)	143
2		

Fire Behavior Characteristics

0.6 m/min

3.7	Head fire rate of spread
64	Fuel consumption
12	Frontal fire intensity

Description of Fire Behavior:

Fire spread readily across litter and <u>Caldonia</u> when pushed by small gusts of wind. Flames exceeded a few centimeters in height only in the occasional small concentrations of woody fuels and in the lowest, lichen-covered, dead branches of a few young trees.

```
1.0 kg/m<sup>2</sup>
190 kW/m Type of Fire: creeping surface fire
```



Experimental Fire: Unit 3

Fire Weather Observations

14

FWI System Fire Behavior Indexes

Initial Spread Index (ISI) Buildup Index (BUI) Fire Weather Index (FWI)

FWI System Fuel Moisture Codes

24.5°C	Fine Fuel Moisture Code (FFMC)	89.0
45%	Duff Moisture Code (DMC)	18
4.8 km/h	Drought Code (DC)	151
3		

Fire Behavior Characteristics

1.0 m/min

7.8 Head fire rate of spread28 Fuel consumption13.7 Frontal fire intensity

Date: July 24

Description of Fire Behavior:

- 9.0 Spread was slow. Flames were generally less than18 0.6 m high, but brief flare-ups occurred in
 - occasional patches of fine dead fuels, low shrubs, small pines. Some very short-range spotting occurred just ahead of the fire front. Fire frequently ran to the tops of the pines in the abundant tree lichens and bark flakes, but almost never involved other aerial fuels.

2.0 kg/m² 620 kW/m *Type of Fire:* low vigor surface fire



Experimental Fire: Unit 2

Fire Weather Observations

Dry-bulb temperature	27.0
Relative humidity	39
10-m open wind	8.5 kn
Days since rain	

FWI System Fire Behavior Indexes

Initial Spread Index (ISI)
Buildup Index (BUI)
Fire Weather Index (FWI)

FWI System Fuel Moisture Codes

Fine Fuel Moisture Code O°C (FFMC) 39% Duff Moisture Code (DMC) m/h Drought Code (DC) 6

Fire Behavior Characteristics

6.9 Head fire rate of spread 42 Fuel consumption Frontal fire intensity 15.3

Date: August 2

0.9 m/min 2.39 kg/m² *Type of Fire:* low vigor surface fire 670 kW/m

90.3

Description of Fire Behavior:

Fire spread was slow but rather steady. Flames

were generally less than 0.6 m high. A few trees 28 214

torched, and one spot fire occurred within the unit



Experimental Fire: Unit 4A Date: August 3

Fire Weather Observations

Dry-bulb temperature	29.0°C
Relative humidity	40%
10-m open wind	8.5 km/h
Days since rain	7

FWI System Fire Behavior Indexes

Initial Spread Index (ISI)
Buildup Index (BUI)
Fire Weather Index (FWI)

FWI System Fuel Moisture Codes

.0°C Fine Fuel Moisture Code 40% (FFMC) m/h Duff Moisture Code (DMC) 7 Drought Code (DC)

Fire Behavior Characteristics

2.0 m/min

7.2 Head fire rate of spread46 Fuel consumption16.8 Frontal fire intensity

Description of Fire Behavior:

- 90.6 Fire spread was steady. Fire frequently burned into
- 31 the crowns, using thee lichens and bark flakes as
- 222 ladder fuels. Occasionally enough heat was generated to torch out the green foliage. Shortrange spotting occurred around hot spots.

1.54 kg/m ²	
950 kW/m	<i>Type of Fire:</i> moderately vigorous surface fire



Experimental Fire: Unit 7

Fire Weather Observations

Dry-bulb temperature	23.0°C
Relative humidity	48%
10-m open wind	8.5 km/h
Days since rain	10

FWI System Fire Behavior Indexes

Initial Spread Index (ISI)
Buildup Index (BUI)
Fire Weather Index (FWI)

FWI System Fuel Moisture Codes

Date: August 6

Fine Fuel Moisture Code	90.9
(FFMC)	43
Duff Moisture Code (DMC)	246
Drought Code (DC)	
	(FFMC) Duff Moisture Code (DMC)

Fire Behavior Characteristics

7.5	Head fire rate of spread	2.0 m/min
60	Fuel consumption	2.02 kg/m ²
19.9	Frontal fire intensity	1230 kW/m

Description of Fire Behavior:

Spread was moderately fast where exposure to wind was greatest. Limited crowning occurred in one quarter of the unit, but elsewhere steady surface fire prevailed. Numerous small spot fires developed just outside the downwind side of the unit, nad the only long-range spot of the project was 140 m away.

Type of Fire: moderately vigorous surface fire



Experimental Fire: Unit 4B

Fire Weather Observations

Dry-bulb temperature	31.0°C
Relative humidity	26%
10-m open wind	8.5km/h
Days since rain	8

FWI System Fire Behavior Indexes

Initial Spread Index (ISI)
Buildup Index (BUI)
Fire Weather Index (FWI)

FWI System Fuel Moisture Codes

Date: July 4

Fine Fuel Moisture Code	93.6
(FFMC)	36
Duff Moisture Code (DMC)	231
Drought Code (DC)	
	(FFMC) Duff Moisture Code (DMC)

Fire Behavior Characteristics


10.9	Head fire rate of spread	3.4 m/min
52	Fuel consumption	1.86 kg/m ²
24.1	Frontal fire intensity	1900 kW/m

Description of Fire Behavior:

Increased fire intensity was apparent from taller flames and faster spread immediately upon ignition. Torching of crowns was common. Every case of torching resulted in abundant spot fires, which considerably increased the spread rate over that

attained through continuous spread in surface fuel.

Type of Fire: very intense surface fire



Experimental Fire: Unit 6

Date: August 5

Fire Weather Observations

Dry-bulb temperature	30.5
Relative humidity	33
10-m open wind	16.9 km
Days since rain	

FWI System Fire Behavior Indexes

Initial Spread Index (ISI)	
Buildup Index (BUI)	
Fire Weather Index	;
(FWI)	

Description of Fire Behavior:

A crown fire developed almost immediately. flames were about 30 m high, 10 m higher than the trees. Spotting and high fire intensity resulted in a small, quickly controlled escape.

FWI System Fuel Moisture Codes

5°C	Fine Fuel Moisture Code (FFMC)	93.7
33%	Duff Moisture Code (DMC)	41
m/h	Drought Code (DC)	239
9		

Fire Behavior Characteristics

16.9	Head fire rate of spread	6.1 m/min
57	Fuel consumption	3.92 kg/m ²
34.0	Frontal fire intensity	7460 kW/m

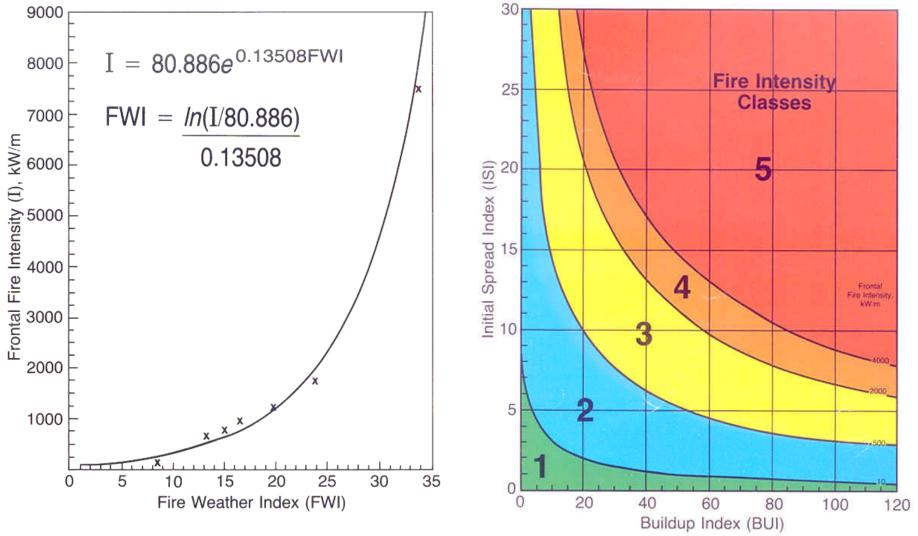
Type of Fire:

developing active crown fire

Graph 1

Graph 2

Frontal fire intensity as a function of the Fire Weather Index for the Darwin Lake Project experimental fires.



Fire Intensity Classes (refer to Table 1 for the fire control management applications).

Table 1

Fire behavior characteristics and fire suppression interpretations association with the Fire Intensity Classes in Graph 2

	Frontal fire	Surface Head Fire ¹		_	
Fire intensity class	intensity (kW/h)	Flame length (m)	Flame height (m)	Type of fire and fire suppression difficulties	Fire Weather Index (FWI) ²
1	<10	<0.2	<0.1	Firebrands that cause an ignition to occur are self-extinguishing (i.e., fire fails to spread). Going fires remain of the smouldering ground or subsurface variety, provided there is a forest floor layer of significant dept and a general level of dryness ³ . Extensive mop-up is generally required.	0-3
2	10-500	0.2-1.4	0.1-1.0	Creeping or gentle surface fire. Direct manual attack at fire's head or flanks by firefighters with hand tools and water is possible. Constructed fireguard should hold.	4-13
3	500-2000	1.4-2.6	1.0-1.9	Low vigor to moderately or highly vigorous surface fire. Hand- constructed fireguards likely to be challenged. Heavy equipment (bulldozers, pumpers, retardant aircraft, skimmers, helicopter with bucket) generally successful in controlling fire.	14-23
4	2000-4000	2.6-3.5	1.9-2.5	Very vigorous or extremely intense surface fire (torching common). Control efforts at fire's head may fail.	24-28
5	>4000	>3.5	>2.5	Intermittent crown fire ⁴ to active crown fire development (at >1000 kW/m) ⁵ . Very difficult to control Suppression action must be restricted to fire's flanks. Indirect attack with aerial ignition (i.e., helitorch and/or A.I.D. dispenser) may be effective.	>29

- ¹ Flame length based on relationship with fire intensity according to Byram (1959). Flame height based on flame length and a 45° flame angle (Alexander 1982).
- ² Based on the second equation given in Graph 1, except the upper and lower FWI values for Fire Intensity Classes 1 and 2 were determined from Van Wagner (1987) since none of the Darwin Lake fires were conducted at the very low end of the frontal fire intensity scale.
- ³ Drought Code (DC) > 300 and /or Buildup Index (BUI) >40.
- ⁴ Synonymous with passive crown fire as described by Van Wagner (1977) (Merrill and Alexander 1987).
- ⁵ Violent physical behavior probable at frontal fire intensities greater than 30000kW/m (i.e., blow-up or conflagration type fire run); suppression actions should not be attempted until burning conditions ameliorate.

ACKNOWLEDGMENTS

Ack The photos were taken by members of the Canadian Forestry Service fire research documentation team involved in the Darwin Lake Experimental burning Project. Special acknowledgment is accorded to B. Clinton, G.R. Fahnestock, D. Quintillio, B.J. Stocks, and C.E. Van Wagner. B.D. Lawson, J. Samoil, and C.E. Van Wagner offered many useful comments on the draft manuscript.

REFERENCES

Alexander, M.E. 1982. Calculating and interpreting forest fire intensities. Can. J. Bot. 60:349-357.

Andrews, P. L.; Rothermel, R.C. 1982. Charts for interpreting wildland fire behavior characteristics. USDA For. Serv., Intermt. For. Range Exp. Stn., Ogen, Utah. Gen. Tech. Rep. INT-131.

Burbidge, F.; Janz, B. 1974. The fire that didn't make the headlines. Enrion. Can., Atmos. Environ. Serv., Downsview, Ontario. Zephyr September 1974:20-23.

Byram, G.M. 1959. Combustion of forest fuels. Pages 61-89 in K.P. Davis, ed. Forest fire: control and use. McGraw-Hill, New York, NY.

Canadian Forestry Service. 1984. Tables for the Canadian Forest Fire Weather Index System. 4th ed. Environ. Can., Can. For. Serv., Ottawa, Ontario. For. Tech. Rep. 25.

Fahnestock, G.R. 1975. Many cooks--good soup! Environ. Can., Can. For. Serv., North. For. Res. Cent., Edmonton, Alberta. For. Rep. 4(4):8.

Kiil, A.D.; Quintillio, D.; Alexander, M.E. 1986.
Adaptation of a national system of fire danger rating in Alberta, Canada: a case study in technology transfer.
Pages 410-421 in Proc. 18th IUFRO World Congr., Div.
6. Gen. Subj. Int. Union For. Res. Org., Vienna, Austria.

Quintillio, D.; Fahnestock, G. R.; Dubé, D.E.. 1977. Fire behavior in upland jack pine: the Darwin Lake Project. Fish. Environ. Can., Can. For. Serv., North. For. Res. Cent., Edmonton, Alberta. Inf. Rep. NOR-X-174.

Van Wagner, C.E. 1977. conditions for the start and spread of crown fire. Can. J. For. Res. 7:23-34.

Van Wagner, C.E. 1987. Development and structure of the Canadian Forest Fire Weather Index System. Can. For. Serv., Ottawa, Ontario. For. Tech. Rep. 35.

Van Wagenr, C.E.; Pickett, T.L. 1985. Equations and FORTRAN program for the Canadian Forest Fire Weather Index System. Can. For. Serv., Ottawa, Ontairo. For. Tech. Rep. 33.

Weber, M.G.; Hummel, M.; Van Wagner, C.E. 1987. Selected parameters for fire behavior and *Pinus Banksiana* Lamb. regeneration in eastern Ontario. For. Chron. 64:340-346.

THE AUTHORS

Both authors are fire research officers with the Canadian Forestry Service's Western and Northern Region, which is headquartered at the Northern Forestry Centre (NoFC) in Edmonton, Alberta. Marty Alexander is located at NoFC, where he is the study leader responsible for fire danger rating/fire behavior research and development in the Canadian prairie provinces and Northwest Territories. Bill De Groot is currently stationed a the Saskatchewan District Office in Prince Alberta, where is specializes in technology and information transfer with respect to fire management in Saskatchewan

CORRECT CITATION:

Alexander, M.E.; De Groot, W.J. 1988. Fire behavior in jack pine stands as related to the Canadian Forest Fire Weather Index (FWI) System. Can. For. Serv., North. For Cent., Edmonton, Alberta. Poster (with text).

This publication was printed with funds provided by Canada-Manitoba Forest Renewal Agreement, Canada Saskatchewan Forest Resource Development Agreement, and Canada-Alberta Forest Resource Development Agreement.

This publication is available at no charge from:

Northern Forestry Centre Canadian Forestry Service 5320 - 122 Street Edmonton, Alberta T6H 3S5

Saskatchewan District Office Canadian Forestry Service 101 - 15 Street East Prince Albert, Saskatchewan S6V 1G1

Manitoba District Office Canadian Forestry Service 104 - 180 Main Street Winnipeg, Manitoba R3C 1A6

