Indian and Northern Affaires indiennes Affairs Canada
 northern geoscience centre

 AGGS Alberta Georogical Survey
 Image: Affaires indiennes et du Nord Canada
 Image: Affaires indiennes et du Nord Canada
 Image: Affaires indiennes et du Nord Canada
 Image: Affaires indiennes industry and Resources
 Image: Affaires indiennes industry and Resources

Comparison of U-Pb detrital zircon datasets from the Hurwitz, Amer and Ketyet River groups, towards stratigraphic correlation of the basal Paleoproterozoic sequence of the WCP

**Rob Rainbird, Bill Davis and Sally Pehrsson** 

**Geological Survey of Canada** 



Natural Resources Canada Ressources naturelles Canada

# Acknowledgements

Cameco Corporation, Comaplex Minerals and Cumberland Resources for logistical support

Nicole Rayner for lab assistance

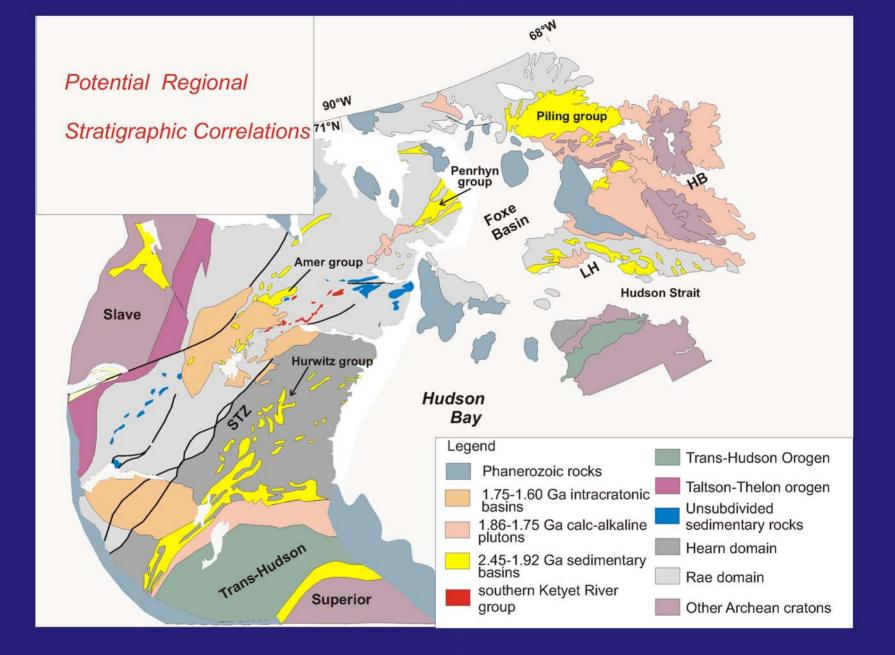
Eva Zaleski and Grant Young for published and archival data

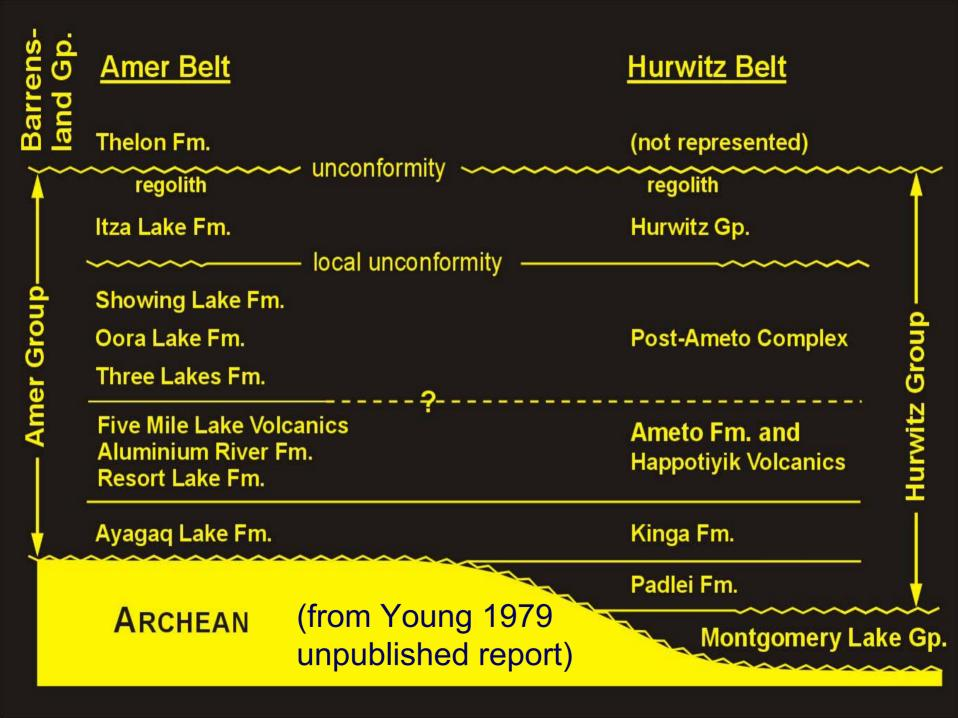
Larry Aspler and Jeff Chiarenzelli-Hurwitz study

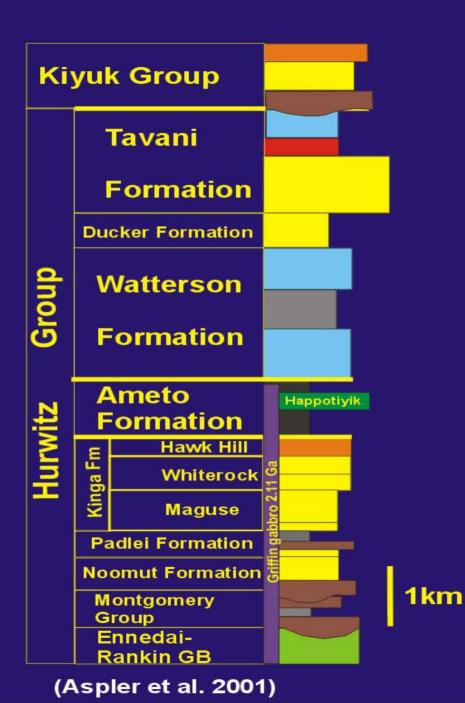
## Correlation of basal Paleoproterozoic sequences in the WCP

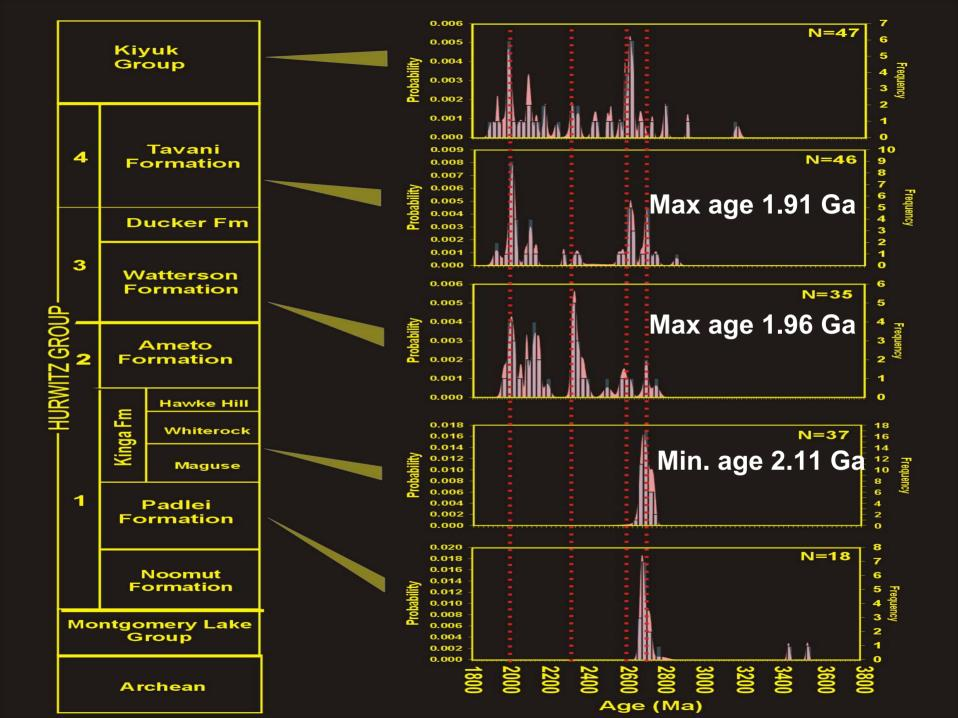
- Important for fixing relative positions of underlying Archean terranes through time
- Assessing scale of tectonic processes responsible for sedimentary basin formation
- Best way to establish correlations is via sequence stratigraphic analysis combined with chronostratigraphy

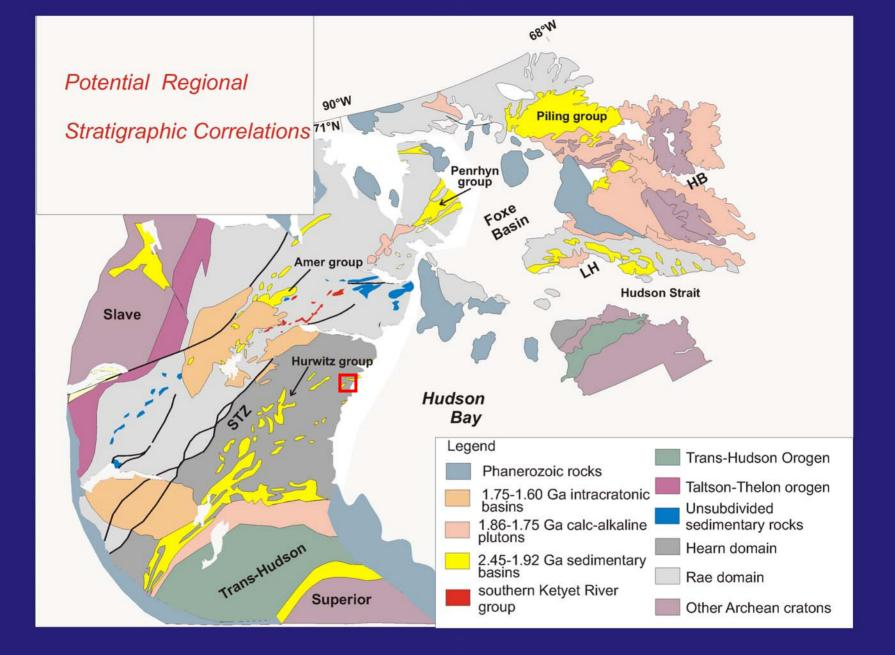
Direct dating not always possible-DZG is employed to establish maximum ages and to establish provenance as a means of assessing relative influence of local and regional tectonic processes

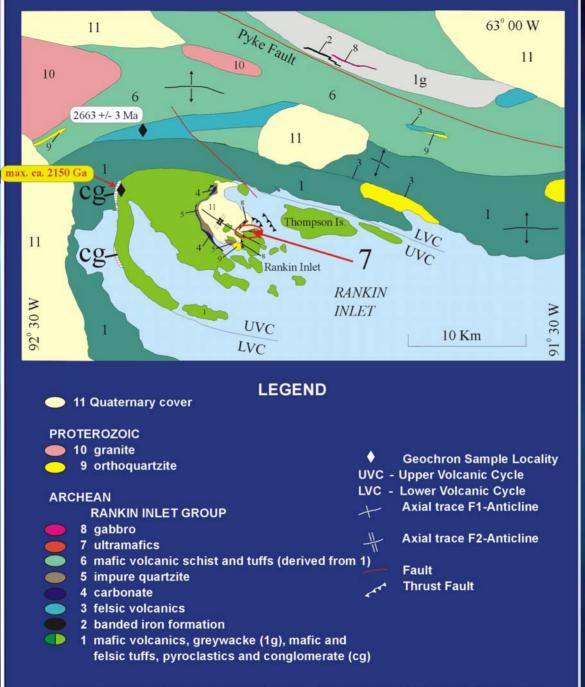




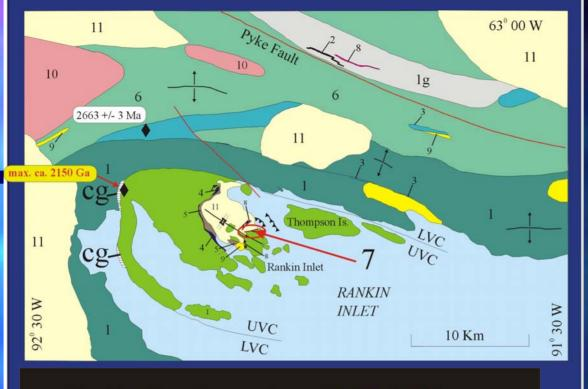




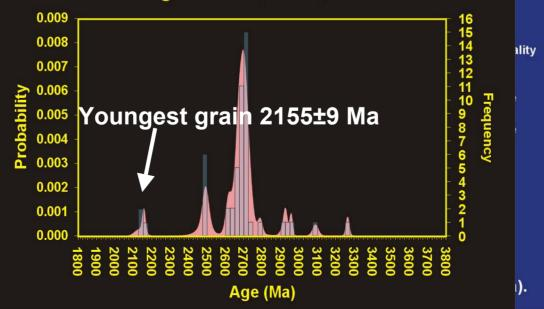


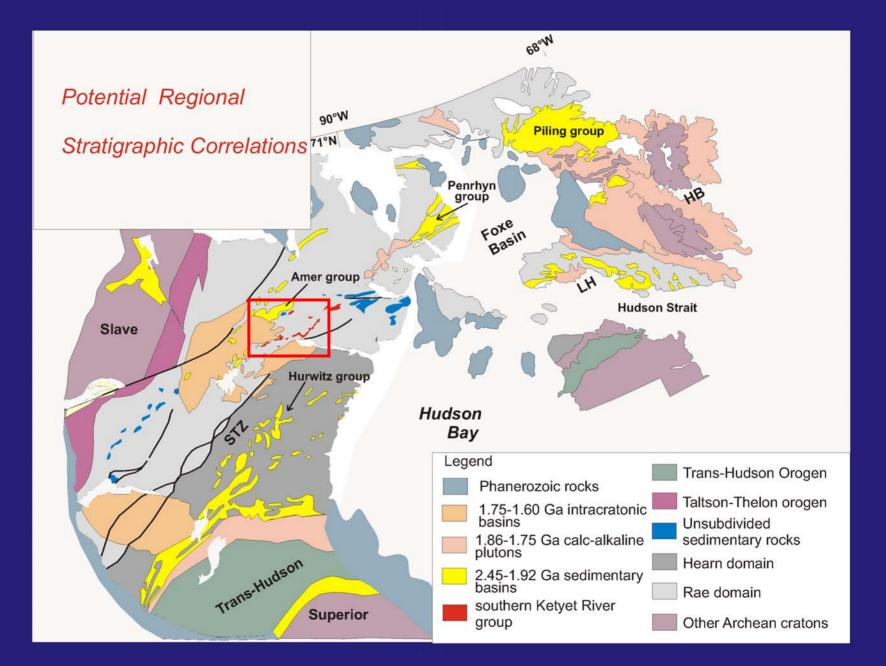


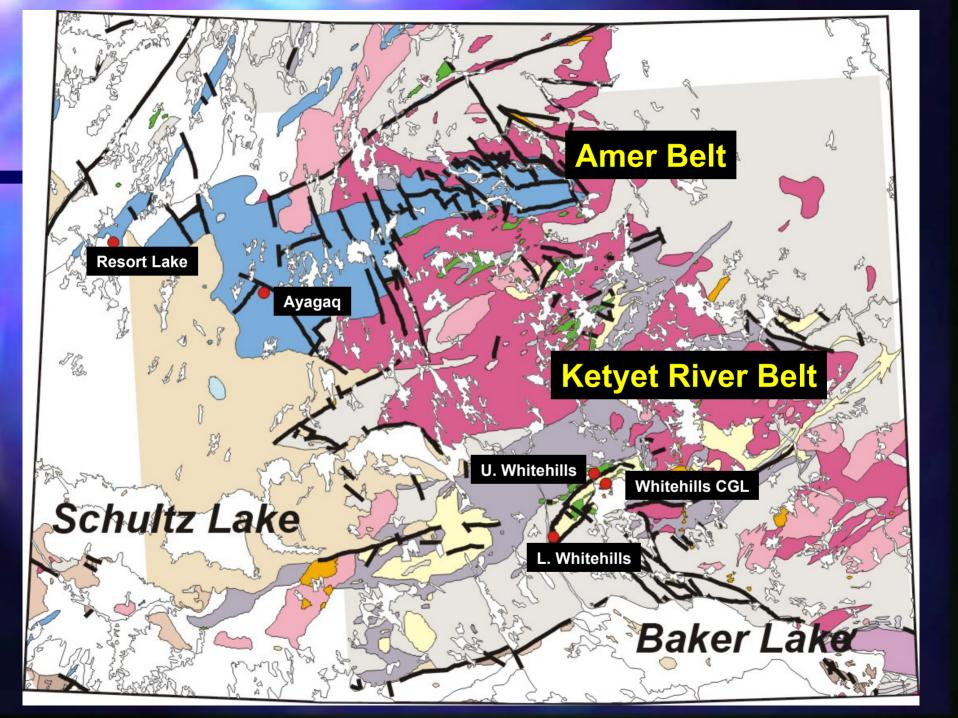
Simplified geological sketch map, Rankin Inlet Area (after Tella).

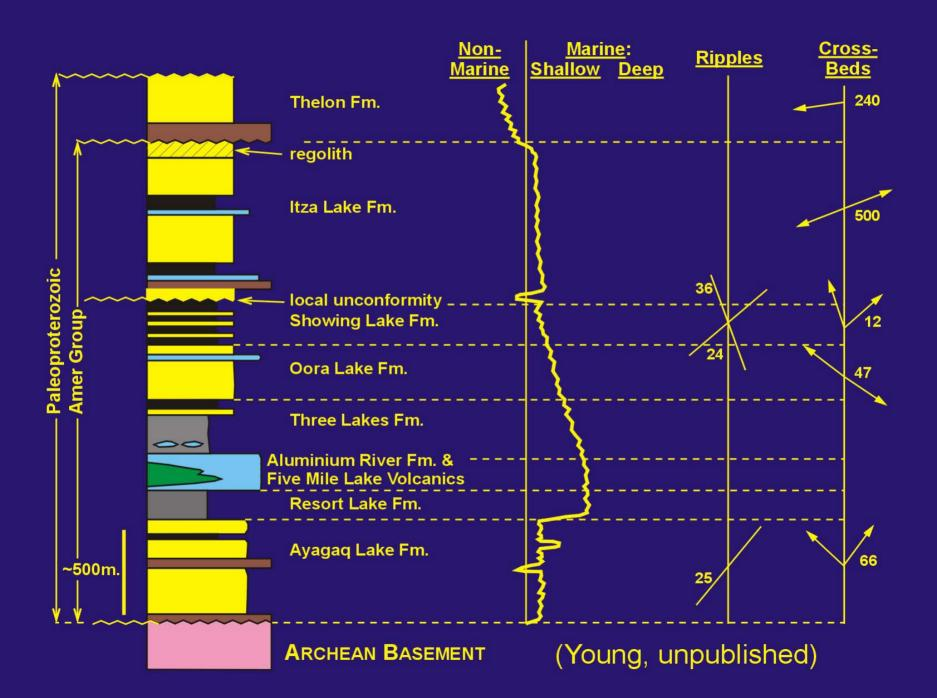


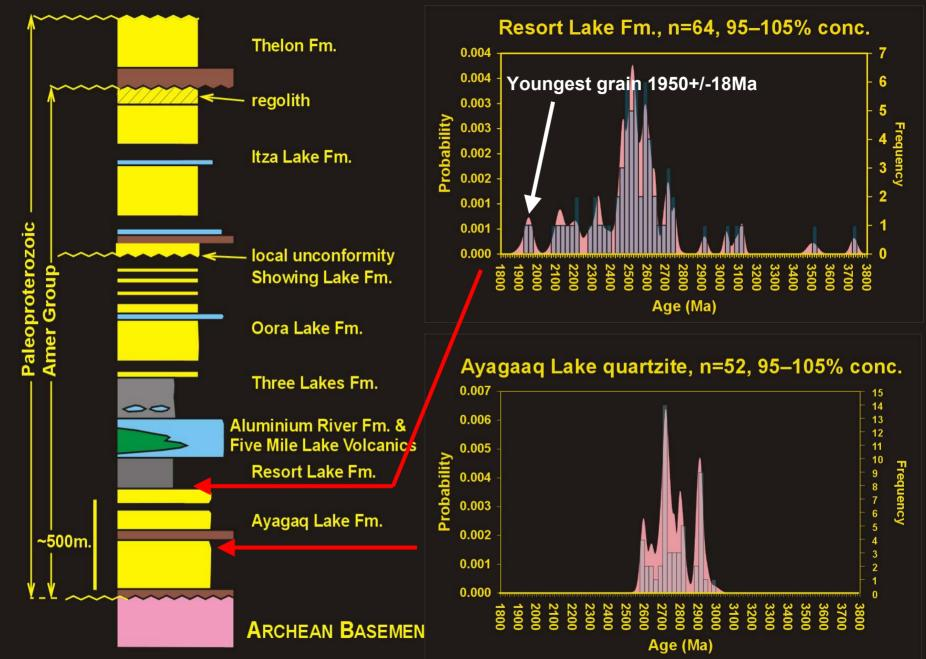
Rankin Conglomerate, n=55, 95–105% conc.



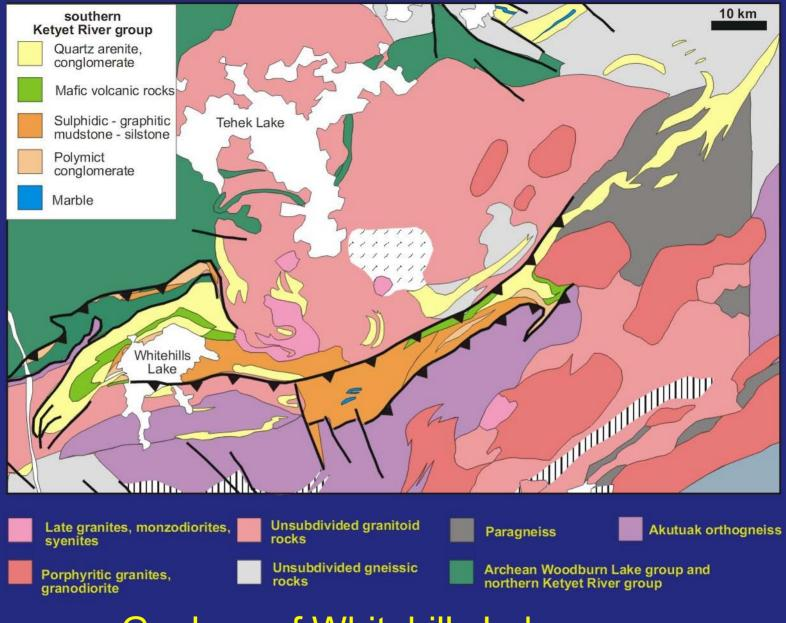






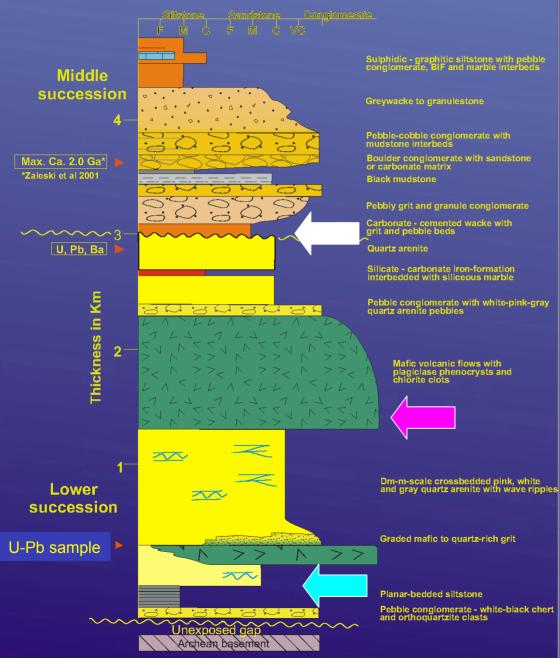


Stratigraphy from Young, unpublished



### Geology of Whitehills Lake area


#### Stratigraphy of the southern Ketyet Group, Whitehills Lake



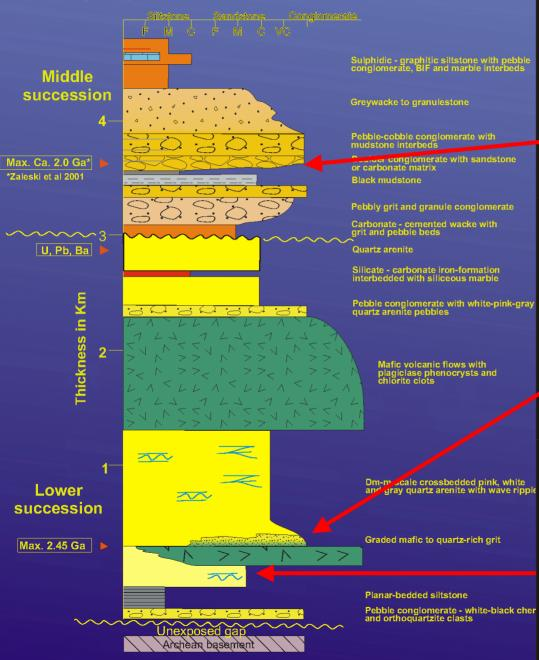




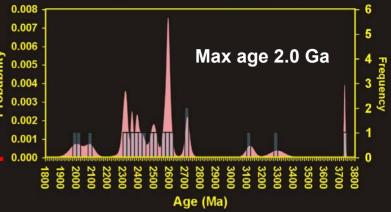




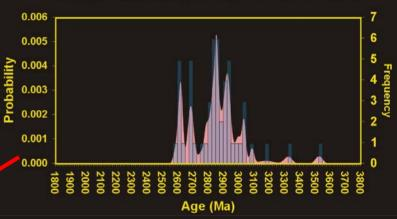
#### Stratigraphy of the southern Ketyet Group, Whitehills Lake



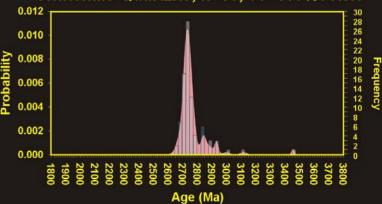
#### Ketyet Conglomerate, n=25, 95-105% conc.



Ketyet Quartzite, n=56, 95-105%conc.



Whitehills Quartzite, n=85, 95–105%conc.



#### Piling group

