## **Medicine Hat**

www.medicinehat.ca

### Welcome

The community of Medicine Hat extends a warm southern Alberta welcome to everyone. For those who are familiar with Medicine Hat...come on back and see how we've grown. For those of you that are just discovering Medicine Hat.....you're going to want to stay!

As a Council, it is our job to set a course that will allow our city to achieve its vision to be a "Community of Choice" - to be a place where people choose to live, work and play. Medicine Hat residents and businesses enjoy a quality of life that is hard to match. We have so much to offer. Besides being the sunniest city in Canada with mild winters, it's the friendliness of our residents, great outdoor experiences, and a quality of life that are second to none. In addition to Medicine Hat being a great place to live, it is our people, our natural resources and our location that make Medicine Hat a sought after community.

Our city has grown to a population in excess of fifty-six thousand and our economy is firing on all cylinders. As a result of the entrepreneurial spirit of our forefathers, Medicine Hat invested and developed its own gas and electrical utilities in the early 1900s. Careful stewardship and sound strategic business decisions have resulted in these utilities providing the community of Medicine Hat with an unmatched quality of life. Medicine Hat residents and businesses experience the lowest combined tax rates in Canada, the lowest utility rates in Alberta, friendly people, safe streets and an enviable climate.

The scenic South Saskatchewan River valley is the backdrop for Medicine Hat, a community with more than 90 kilometres (56 miles) of hiking/biking trails and 250 hectares of parks. There are six first class golf courses and a multitude of superior sport/leisure facilities.



Arts, culture and music play a key role in the lives of our residents. The Esplanade Arts and Heritage Centre officially opened its doors on October 22, 2005. The Esplanade brings together our museum, archives and art gallery. In addition, the Esplanade adds a new performing arts theatre and discovery centre all under one roof. The Esplanade is a place for everyone - a community centre at the centre of the community - where we will celebrate and showcase the spirit of Medicine Hat.

We have a deep and interesting history, which we invite you to discover through our varied tourism destination locations.


Whether you are planning a visit, interested in a new business venture or considering a location for industrial expansion, Medicine Hat is a community of choice, progress and opportunity. Come and experience the "Hat". Our Mission is to "exceed expectations in the value of our services".

Mayor Garth Vallely



### **Area Overview**

The City of Medicine Hat is a thriving city of 56,048 (as of June 2005) people located in Southeastern Alberta.



When Alberta was incorporated as a Canadian Province in 1905, Medicine Hat was the largest southeastern community and its residents were already using natural gas as an inexpensive source of energy. Medicine Hat soon developed as a prime location in western Canada for industry, trade and distribution.

Medicine Hat is located at the southeast entrance to Alberta's industrial corridor. It is the first city in Alberta on the Trans-Canada Highway (Highway 1) and CP Rail. From here, highway networks and railways connect to Pacific ports in British Columbia and the State of Washington. The city has excellent air, highway and rail facilities and is served by regional and national airlines, rail companies and trucking companies.

The Trans-Canada Highway and 13th Avenue SE underpass was completed in November, 2004. The \$10 million interchange project was funded completely by the Alberta Government and included east and west bound bridges. Approximately 16,000 vehicles a day travel Highway 1 in the location of the new interchange.

Medicine Hat is a diversified manufacturing centre producing a variety of industrial and consumer goods for domestic and export markets. In addition, agriculture is also a major contributor to the economic stability of the Medicine Hat area.

The people who live and work in Medicine Hat come from a diversified rural agricultural and small business background with good work skills, experience with shift work, dedication to training and a strong work ethic. Medicine Hat is one of the most highly industrialized cities in Canada on a per capita basis. Also, Medicine Hat has a high quality of life, with numerous outdoor and indoor

recreational facilities as well as cultural facilities.

City Council completed a review of the Municipal Development Plan, which provides a 20-year planning horizon for the city. By 2024, the plan calls for continued self-sufficiency from energy and land development. We will respect our natural resources and be conscientious stewards of water and energy. We will continue to have a safe and attractive community due to well-managed growth. The city will continue to thrive and attract people. We will continue to be blessed with above-average community services and still have below average costs of living. Medicine Hat will be THE magnet for services and is a major driver of economic opportunity within the region. We are a community that others can only dream about.



A number of events put Medicine Hat in the national spotlight. In 2004, our very own Kalan Porter won the Canadian Idol title (Kalan Porter). The Medicine Hat Tigers won the 2004 Western Hockey League Championship. We hosted the 2004 Continental Cup of Curling and the 2005-2006 Canada Cup Baseball Championships. In addition, Medicine Hat has been awarded the 2008 Alberta Summer Games.

### **Climate**

Medicine Hat is Canada's sunniest city. The 2005 Environment Canada study reports that Medicine Hat receives an average of 2,513 hours of sunshine per year, which

makes it the sunniest city in all of Canada.

The climate in Medicine Hat is semi-arid and characterized by dry, hot summers and mild winters. Warm chinook winds during the winter add to the pleasant weather conditions. The average temperature during July is 23 Celsius (73.4 Fahrenheit); during January is -12.6 Celsius (9.3 Fahrenheit). Mean rainfall is only 230 mm (8.7 inches) per year.



# **Community Services**

#### **MUNICIPAL**

City of Medicine Hat City Hall, 580 - 1st Street SE Medicine Hat, Alberta

T1A 8E6

Tel: 403-529-8353 Fax: 403-502-8061

Toll Free: 1-888-4-The-Hat (1-888-484-3428)

Website: www.medicinehat.ca email: business@medicinehat.ca

#### Search the website for:


- Assessment and Taxation
- Building Permits and Inspections
- Business Licence
- Business Support
- Land and Properties
- Licensing
- Transit
- Public Utilities
- Parks and Outdoor Recreation
- Community Development
- Culture and Recreation
- Medicine Hat Public Library

#### **Alberta Government**

Advanced Education Alberta Agriculture Alberta Economic Development Alberta Opportunity Company Child Welfare Crown Prosecutor Court of the Queen's Bench Energy Resources Conservation Board Family and Social Services Fish and Wildlife Medical Examiner-Coroner Mental Health Clinic Medicine Hat Remand Centre Provincial Parks Provincial Court Public Lands Transportation and Utilities Vehicle Inspection

#### **Government of Canada**

- Environment Canada
- Federal Business Development Bank
- Canada Employment Centre
- National Defence [CFB Suffield]
- Prairie Farm Rehabilitation Administration
- Revenue Canada
- Transport Canada



Architectual stylings of St. Patrick's Church

## **Community Lifestyle**

#### RECREATION

Medicine Hat residents have more recreational facilities per capita than most other cities in Canada. We offer superior recreational facilities, more than 90 kilometres (56 miles) of hiking/biking trails and 250 hectares of parks. There are six first-class golf courses, three indoor and four outdoor pools, six indoor ice arena's, indoor and outdoor waterslides, soccer fields, baseball diamonds, tennis courts, skateboard park and BMX track. If you enjoy ice, water or sun, there's a sport for every season.

Major parks in Medicine Hat include Echo Dale Park Regional Park [650 acre park with man-made swimming lake and boating lake], Strathcona Island Park [100 acre park designed for family activities], Police Point Park [400 acre natural woodland park], and Kin Coulee Park [100 acre park designed for family activities].

The newest addition to Medicine Hat's numerous leisure and recreational facilities is the South Ridge Recreation and Wellness Centre. The Centre opened its doors in 2004 and was made possible by a five-party agreement involving the Family YMCA, Medicine Hat Catholic Board of Education, The Medicine Hat School District #76, Southridge Community Association and the City of Medicine Hat. The centre has a mulit-purpose room for classes and/or meetings, weight room, walking/running track, cardio workout room and field house gymnasium.

The Medicine Hat Family Leisure Centre is located on 23 hectares (57 acres) in the northwest part of the city. The \$17.3 million state of the art facility includes a 50 metre multipurpose pool, a wave pool, swirl pool, children's pool, steam room and the "Rip-n-Rattler" water slide. Located in the same building is a 100' x 200' ice surface (hockey rink) along with a variety of meeting rooms, entertainment rooms and food concession. Outside activities have not been forgotten at the Centre as it boasts three regulation size soccer pitches, one premier (lighted) sports field for football/soccer/rugby and four high quality ball diamonds.

For the avid hockey sports fan, Medicine Hat is home to the Medicine Hat Tigers of the Western Canada Junior Hockey League.

Three private campgrounds and one municipally operated campground provide a full range of facilities (224 camping sites). All of the campgrounds offer access to the regional trail system, the Trans-Canada Highway (Highway 1) and Highway #3 providing

visitors with safe and easy access to many of the city's major parks, attractions and businesses.

Medicine Hat is 45 minutes from Cypress Hills Provincial Park. Cypress Hills is one of the few areas in the southeast untouched by the glacial period. The Park offers superb recreational amenities including boating, hiking and skiing. The park is a great place to spend a weekend camping!

#### **COMMUNITY ORGANIZATIONS**

With over 312 organizations in Medicine Hat, there is a club to interest everyone. For more information, please refer to the Southeast Alberta Regional Directory, which lists contact names, meeting times and fees for every organization in Medicine Hat. Visit the City of Medicine Hat's website at www.medicinehat.ca and follow the links under City Services/Community Development/Community Organizations, or call the City of Medicine Hat Community Development Department at (403) 529-8311 for a copy.

#### **RELIGIOUS FACILITIES**

There are more than 40 places of worship in Medicine Hat, covering most denominations. A complete listing of churches and religious organizations is found in the Telephone Directory Yellow Pages under "church and religious organizations".

#### SPECIAL ANNUAL EVENTS/ATTRACTIONS

The Esplanade Arts and Heritage Centre, a multi-million dollar project, officially opened its doors on October 22, 2005. The Esplanade brings together our museum, archives and art gallery, as well as adds a new performing arts theatre and discovery centre all under one roof. The Esplanade is a place for everyone - a community centre at the centre of the community - where we will celebrate and showcase the spirit of Medicine Hat.

The award-winning Medicine Hat Cultural Centre, located on the Medicine Hat College campus, houses the College's Conservatory of Music and Dance for students of all ages. The facility provides teaching and studio space for visual artists and rehearsal and performance space for dance and theatre groups hosted by community cultural organizations. Programs offered by the City in the arts and crafts are available to the entire community.



Downtown Medicine Hat's symbol of progress and efficiency, the award-winning City Hall, embodies a startling architectural style complete with a myriad of windows letting in the Southern Alberta sunshine. City Hall is home to a brick mural by local artist James Marshall which depicts one of the legends of Medicine Hat.

The Police Point Nature Centre is located in a nature reserve and offers interpretive programs which explore the natural and historical aspects of the South Saskatchewan River Basin.

The Medicine Hat Public Library also hosts art exhibits, concerts and public seminars. Other attractions in Medicine Hat include the Connaught Golf Club, Medicine Hat Golf and Country Club, Cottonwood Coulee Golf Course, Downtown Historic Tour, Saamis TePee, Gas City Campground, Wild Rose Campground, Exhibition and Stampede

Grounds, and waterslides.

#### **ANNUAL EVENTS:**

- The Spectrum Festival June
- Canada Day Celebration July 1
- Home & Garden Tradeshow March
- Medicine Hat Exhibition & Stampede July/August
- Medicine Hat Indoor Pro Rodeo
- Medicine Hat College Rattler Run
- YMCA Fun Run
- Christmas Craft Tradeshow November

#### **ANNUAL CULTURAL EVENTS:**

- Jazz Festival June
- Junior Strings Camp
- Rotary Music Festival March
- One Act Play Festival
- Musical Theatre
- Craft Co-Mingle November
- Artisan's Fair September

#### **HOSPITALITY**

Nightlife, dining and shopping are other great traditional activities that are widely enjoyed. Medicine Hat also has 3 shopping malls: the Medicine Hat Mall, South View Centre and the Medicine Hat Co-op Mall. The City also has several power centres such as the Real Canadian Superstore, Wal-Mart, London Drugs, Winners, The Bay, Sears, Zellers, Canadian Tire, SportCheck, Home Depot, Totem Building Supplies, Leons Furniture, Revy Home Centres and Staples.


Medicine Hat has a healthy, safe and energetic downtown with over 200 businesses and services including jewellers, clothing stores, legal and accounting professionals, drugstores, movie theatres and many fine restaurants and hotels. Downtown Medicine Hat has maintained its historic charm with antique gas lamps and brick sidewalks. The beautiful downtown district is attractive to customers whose patronage keeps the downtown shops thriving.

#### **ACCOMMODATION**

Medicine Hat has a wide range of local and regional hotels, with in excess of 1200 rooms available in the city. A complete listing of accommodations is listed in the Telephone Directory under Yellow Pages "Hotels and Motels".

#### **RESTAURANTS**

There are a variety of dining experiences, including many ethnic specialty restaurants, available in Medicine Hat. A complete listing of restaurants is listed in the Telephone Directory under Yellow Pages "Restaurants".



Family Leisure Centre - Good times for all!!

### **Economic Base**

Natural resources in the Medicine Hat area include clay deposits, natural gas, coal, oil and construction aggregates such as sand and gravel.

Agriculture is a primary contributor to the economy of the Medicine Hat area. With the longest growing season [120+days] and the highest number of growing degree days, the area produces a variety of crops which provide feed for the livestock industry and raw materials for food processing industries. Much of the area is irrigated although traditional dryland farming is still predominant. Wheat constitutes a major portion of both dryland and irrigated crops. Other crops include canola, flax, barley and oats. Specialty crops include corn, carrots, safflower, sunflowers and beans. In addition, the Medicine Hat - Redcliff area is known as the "Greenhouse Centre of Western Canada", with more acres under glass than any other area [~97 acres in 2006]. The cattle industry is also a major component of the agricultural sector around Medicine Hat. Finally, food processing is one of the most important economic development opportunities in southern Alberta.

Manufacturing is one of the strongest sectors of the Medicine Hat economy, producing a variety of industrial and consumer goods for domestic and export markets including tires for automobiles and heavy equipment, anhydrous ammonia and granulated urea for fertilizers, clay brick and refractories, thermal carbon black, catalyst compounds for gasoline production, compressors, pressure vessels, furniture, playground equipment, flour, cereals and feeds, business forms and commercial printing.

Canadian Forces Base Suffield is a 1,000 square mile facility located 56 km (34.8 miles) northwest of Medicine Hat. This training area is shared with the British Army Training Unit [BATUS]. CFB Suffield is the largest testing area for advanced weapons technology and military robotics applications. These combined activities contribute \$120 million per year to the local economy through payrolls in military and civilian personnel and purchases of goods and services.

The strengths of the manufacturing and service sector in combination with agriculture and the economic benefits associated with Canadian Forces Base Suffield support a strong and expanding retail sector in Medicine Hat.



Canadian and British military training at CFB Suffield

### **Economic Facts**

In addition to the major manufacturing businesses summarized below, there are dozens of smaller firms which are important contributors to the economy. Products manufactured by these firms include dairy products, vertical blinds, modular housing, marble and onyx products, playground equipment, ceramic insulators, compressors, storage tanks, pipeline equipment, mining equipment

and drills, pressure vessels, metal fabricated products, potting soil and concrete.

#### **MAJOR BUSINESSES - PRODUCTS/SERVICES**

- Goodyear Canada, Inc. Automotive & Farm Tires
- Canadian Fertilizers Ltd. Liquid Anhydrous Ammonia & Granulated Urea
- I-XL Industries Ltd. Clay Bricks
- Moduline Industries Manufactured Homes
- Cancarb Limited Thermal Carbon Black
- ADM Milling Company Flour, Cereal and Feeds
- Relizon Canada Business Forms, Computer, Register Forms & Snapsets
- Criterian Catalyst and Technologies Hydrotreating & Hydrocracking Catalysts, Catalyst Regeneration
- Allwest Compressor Services Ltd Machine Components [compressor parts]
- Indepor Inc. Electrical Porcelain Insulators
- S.F. Scott Manufacturing Co Ltd Playground Equipment, Chain-link Fencing
- Landmark Feeds Livestock Feeds
- Blinds By Vertican Vertical, Venetians & Pleated Blinds

#### **FINANCIAL INSTITUTIONS**

- Alberta Treasury Branches
- Associates Financial Services of Canada Ltd (AVCO)
- Bank of Montreal
- Bank of Nova Scotia
- Business Development Bank of Canada
- Canada Trust
- Canadian Imperial Bank of Commerce
- Community Credit Union Ltd
- HSBC
- Royal Bank
- Royal Trust
- TD Bank Financial Group
- Trans Canada Credit



Cancarb supplies 60% of the world's thermal carbon black

### **Education**

The Medicine Hat School District #76 has 13 elementary schools and 3 secondary schools (Grades 7-12). School District #76 offers a variety of programs for students, including French Immersion (elementary and high school levels) virtual learning programs, learning assistance programs and outreach programs for junior and senior high school students. District #76 provides programs for students with special needs and also offers training programs for physically and mentally challenged persons. For more information please call (403)528-6700 or visit their web site at Medicine Hat School District #76

The Medicine Hat Catholic Board of Education offers a complete academic program (Kindergarten - Grade 12), including Fine Arts and Business course options. A comprehensive religious education program is offered for all students. The Separate School Division includes six Catholic elementary schools, two middle schools and one high school. For more information please call (403) 527-2292 or visit their web site at Medicine Hat Catholic Board of Education

There are 3 private schools in Medicine Hat, the Cornerstone Christian School, the Medicine Hat Christian School and the Montessori Elementary Institute of Southeastern Alberta. The Centre for Academic and Personal Excellence school is a chartered school. Ecole les Cypress is a public francophone school included in the Greater Southern Public Franophone Education Region #4. For information on these schools, please refer to the yellow pages in the telephone book. Medicine Hat believes that education is the key to the future. Great care is taken to ensure the educational facilities provide the best possible instruction for the city's young people.



Medicine Hat Clay Products Industrial Historic Site

# **Emergency Services**

#### **FIRE PROTECTION**

The Medicine Hat Fire Department operates from three stations. The significant accomplishment of the completion of Gershaw Drive Fire Station #3, brought along approximately 20 new firefighters to the force. The new fire station will save more than \$8,600 annually in energy costs because of the environmental design efficiencies, such as energy efficient 'Low E' glass windows, solar panels for supplementary hot water heating, motion detecting sensors for lighting and low volume water use toilets. [Tel: (403)529-8282 or call 911 for emergencies]

#### **POLICE SERVICES**

The Medicine Hat Police Service has 95 officers. After completing a feasibility study, the Police Service purchased Automated External Defibrillators (AEDs) for police vehicles. Statistics show that AEDs increase the survival rate from cardiac arrest. [Tel: (403) 529-8400 or call 911 for emergencies].

#### **AMBULANCE SERVICES**

Ambulance service is provided through the Palliser Health Region. For further information please contact (403) 529-8000 or call 911 for emergencies.



Grand Opening of Fire Station #3 - Gershaw Drive

### **Health Care**

The Medicine Hat region is served by the Palliser Health Region, which provide acute care, continuing care and community health services. Medicine Hat has excellent health facilities, including the ultra-modern 325 bed Medicine Hat Regional Hospital.

Approximately 31 family physicians and 47 specialists are practising in Medicine Hat. Specialists and facilities in Calgary and Edmonton are also readily accessible by the Palliser Health Region

A number of private and public nursing homes for the elderly and dependent are operational in the community.

Social services in Medicine Hat are provided through the Family and Social Services Department of the Provincial Government, the Social Work Department at the Medicine Hat Regional Hospital and a number of voluntary agencies.

If you wish to obtain more information please call (403)528-5663.



Golfing on one of our six picturesque and challenging courses

# **Key Contacts for Business Development**

#### **MUNICIPAL**

City of Medicine Hat City Hall 580 - 1st Street SE Medicine Hat, Alberta

T1A 8E6

Tel: 403-529-8373 Fax: 403-502-8055

website: www.medicinehat.ca

Garth Vallely, Mayor Tel: (403) 529-8181 Fax: (403) 529-8182

email: mayor@medicinehat.ca. website: www.medicinehat.ca

City of Medicine Hat Business Support Office Keith Crush, Business Development Officer

Toll free 1-888-4THEHAT Direct: (403) 529-8373 Fax: (403) 502-8055

email: business@medicinehat.ca. website: www.medicinehat.ca

#### **REGIONAL**

Economic Development Alliance, Southeast Alberta

Harold Wilson, Executive Director

Tel: (403) 488-7015 Fax: (403) 488-7017 email: info@edalliance.ca. website: www.edalliance.ca

Palliser Economic Partnership Elvira Smid, Administrative Manager

Tel: 403-529-3630 Fax: 403-529-3140

email: business@palliseralberta.com. website: www.palliseralberta.com

Entre-Corp Business Development Centre Ltd.
Community Futures Development Corporation

Les Erickson, General Manager

Tel: (403) 528-2824 Fax: (403) 527-3596

email: bizinfo@entre-corp.com. website: www.entre-corp.com

Medicine Hat and District Chamber of Commerce

Mary-Lou Hansen, Executive Director

Tel: (403) 527-5214 Fax: (403) 527-5182

email: marylou@medicinehatchamber.com website: www.medicinehatchamber.com

Tourism Medicine Hat Toll Free:1-800-481-2822 Direct: (403) 527-6422 Fax: (403) 528-2682

email: marylou@medhatchamber.com website: www.tourismmedicinehat.com

#### **PROVINCIAL**

Alberta Economic Development

Elvira Smid, Regional Manager

elvira.smid@gov.ab.ca

109 Provincial Building

346 - 3 Street S.E. Medicine Hat, Alberta

T1A 0G7

Tel: 403-529-3630 Fax: 403-529-3140

Gloria Filgas, Information Officer

gloria.filgas@gov.ab.ca

Honourable Rob Renner

Minister of Municipal Affairs

Member of the Legislative Assembly [MLA]

Medicine Hat Constituency #227 Legislature Building

10800 - 97 Avenue

Edmonton AB

T5K 2B6

Tel: 780-427-3744 Fax: 780-422-9550

Constituency Office:

620 - 3rd Street SE Medicine Hat, AB

T1A 0H5

Tel: 403-527-5622 Fax: 403-527-5112

medicine.hat@assembly.ab.ca

**Leonard Mitzel** 

Member of the Legislative Assembly [MLA]

Cypress-Medicine Hat Constituency

620 Legislature Annex

9718 107 Street

**Edmonton AB** 

T5K 1E4

Tel: 780-415-9590 Fax: 780-415-0951

Constituency Office:

Trans Canada Place

3, 1299 Trans Canada Way

Medicine Hat, AB

T1B 1H9

Tel: 1-866-339-2191 Tel: 403-528-2191 Fax: 403-528-2278

cypress.medicinehat@assembly.ab.ca

#### **FEDERAL**

Monte Solberg - Minister of Citizenship & Immigration Member of Parliament [MP]

Medicine Hat Constituency House of Commons Ottawa, Ontario K1A 0A6 Telephone: 613-992-4516

Fax: 613-992-6181 Solberg.M@parl.gc.ca

Constituency Office: 419 3rd Street SE Room 24 Medicine Hat, Alberta T1A0G9

### Location

The City of Medicine Hat is the major urban centre in Southeast Alberta, and is the southeast entrance to Alberta's industrial corridor. It is 293 km (182 miles) southeast of Calgary, 1,347 km (837 miles) east of Vancouver, British Columbia, and 467 km (290 miles) west of Regina, Saskatchewan.

As for U.S. locations, Medicine Hat is 160 km (99.5 miles) from the Wildhorse border crossing, 192 km (119 miles) to Coutts - 24 hour border crossing and 1,289 km (801 miles) from Seattle. Click on the following link to Find Medicine Hat



World's Tallest Tepee

# **Post Secondary Education**

The Medicine Hat College is a comprehensive, community oriented college whose primary mission is to provide quality education, training and services to its students and local community. As an innovative and progressive institution, it provides a broadly based educational curriculum, including selected pre-employment trades training, apprenticeship and upgrading programs. The College works closely with local companies to ensure training is appropriate to their requirements and will provide custom-designed training programs to meet the needs of local industries.

The College offers over 40 full-time programs ranging from certificate and diploma programs in business, technology, early childhood development, travel and tourism, rehabilitation services, nursing, police, security and visual communications to university transfer programs.

For more information please call (403) 529-3811 or visit their web site at Medicine Hat College

The Corporate Education Network (CENetwork) is a comprehensive website that promotes a "one-stop-shop" of training services available to individuals and businesses in Southeast Alberta. User of the CENetwork can research, compare and register for training courses, events and facilities all in one centralized online location.

This initiative was made possible through a partnership with Entre-Corp Business Development Centre, Medicine Hat College, Palliser Economic Partnership and the Office of Learning Technologies - Human Resources and Social Development. Visit the CENetwork website at CENetwork

### **Taxation**

#### **MILL RATES [2006]**

Residential: 8.9332 Non-Residential: 20.222 Mill rates are set by bylaws. If you wish to obtain more information please phone (403) 529-8114.



Department of Finance

# **Transportation**

#### **AIR SERVICE**

Medicine Hat's Municipal Airport is operated and maintained by the City of Medicine Hat, located west of the city within ten minutes from the downtown core and also serves Canadian Forces Base Suffield.

The Medicine Hat Municipal Airport is equipped with a 5000 foot runway and up to date aviation/navigational equipment. It has the facilities to accommodate small private aircraft right up to medium haul jet airliners.

Commercial air services are provided by Air Canada. Air Canada offers direct flights daily to Calgary International Airport for links

with all international and domestic flights.

#### **RAIL SERVICE**

Canadian Pacific Railways serves Medicine Hat from its main line. Medicine Hat is a divisional point for CP Rail which splits south to the Crowsnest Pass and north to the Kicking Horse Pass, both links to the Pacific coast. Northern Alberta markets are served through inter-switching with CN Rail and access to the United States can be accomplished at various border points through inter-switching with Burlington Northern Railway and Soo Line Railway.

CP Rail utilizes intermodal transportation systems which combine the benefits of rail and truck.

#### **HIGHWAYS**

The Trans-Canada Highway #1 [east-west] offers direct connections to all major urban centres in Canada. Highway #3 [Crowsnest Highway] connects the city to Vancouver via the southern route through the Canadian Rocky Mountains and south to the U.S. border via Highway #4 at Lethbridge, Alberta [24-Hour Border Crossing - Coutts]. Highway 41 connects Medicine Hat to northern Alberta and south to the U.S. [Border Crossing - Wildhorse].

#### TRUCKING FIRMS

Medicine Hat has a network of trucking firms offering local, provincial, national and international intermodal freight services. The services provided include special bodies and containers for household goods, grain, bulk fertilizer, heavy equipment, oilfield equipment, refrigerated or frozen goods and a broad range of manufactured products.

These trucking firms provide services to the Calgary International Airport and to Pacific ports in Vancouver, Seattle and Tacoma, as well as inter-connections across Canada and the United States.

#### **BUS SERVICES**

Greyhound Bus Lines (www.greyhound.com) operates regular daily scheduled service to all Canadian cities.

#### **TRANSIT**

The City of Medicine Hat provides a fully integrated and fully accessible transit service throughout the community six days a week.

#### **COURIERS AND TAXIS**

Medicine Hat is served by several local and regional courier companies. Local taxi service is provided by Care Cabs Ltd. and Deluxe Central Taxi.



Rail and river - what started our community over 100 years ago

## **Utilities**

#### **ELECTRICAL POWER**

The City of Medicine Hat Electric Utility has been supplying the electrical power needs of the city since 1904. The Medicine Hat power plant, electrical transmission and distribution systems are owned and operated by the City. Rates for electrical energy are set by City bylaws. In addition to supplying the requirements of Medicine Hat, the Utility's service area includes Redcliff, Dunmore and some of the surrounding rural areas. The City's Power Plant was the first utility-owned, combined cycle co-generation plant in Canada.

The successful completion of the General Electric LM6000 gas-fired turbine is a testament to the City's mission to exceed expectations with our services. The main goals in deciding to undertake the \$53 million project were to meet the demands of our Electric Utility customers, improve power plant efficiencies to reduce fuel costs and reduce environmental emissions. In 2004, the City saved \$3.7 million in operating costs compared to the older turbine the LM6000 replaced.

The Electric Utility entered into an agreement with Canada's largest generator of wind energy - Vision Quest - to annually produce and deliver 13,050 megawatt hours of wind power to Alberta's energy grid. Like other consumers of electricity, Medicine Hat has access to this environmentally friendly energy source through its electric energy imports from the grid. Going Green fits with the City's Nature's Best Program, which encourages the production of renewable energy sources, the wise use of natural resources and safeguarding the environment.

There are 3 classes of rates for business, commercial, industrial and institutional consumers based on the level of usage: General Service Rate [Class E.3.1]; General Service Rate [Class E.3.3]; and Primary Metered Rate [Class E.4.1]. Contact the Medicine Hat Electric Utility at (403)529-8262 or visit our website at <a href="https://www.medicinehat.ca">www.medicinehat.ca</a> and click on City Services to follow the links to the Utility Services Division for more information on rates and classifications.

#### **NATURAL GAS**

The City of Medicine Hat Gas Utility has been supplying the community with natural gas since 1901. The City operates a fully integrated production and distribution system. The department operates gas wells in fields within Southeastern Alberta and in Southwestern Saskatchewan.

Rates for gas supply to industries are set by bylaw or special contract. In addition to supplying the requirements of Medicine Hat, the Utility's service also includes the Town of Redcliff and some surrounding rural areas.

Contact the Medicine Hat Gas Utility for information on usage rates and classifications at (403)529-8190 or visit our website at <a href="https://www.medicinehat.ca">www.medicinehat.ca</a> and click on City Services to follow the links to the Utility Services Division.

#### **WATER SUPPLY**

Industrial processing water is supplied by the South Saskatchewan River and an underground aquifer. The water treatment plant [for South Saskatchewan River] has a plant capacity of 205 million litres per day.

Water and sewer user charges are set by bylaws. If you wish to obtain more information please phone (403)529-8176 or visit our website at <a href="https://www.medicinehat.ca">www.medicinehat.ca</a> and click on City Services to follow the links to the Utility Services Division.

#### **WASTE MANAGEMENT**

Medicine Hat's secondary sewage treatment plant has a capacity of 45,000 cubic metres/day. The city's effluent is well below the province's standards.

Solid waste management and a recycling program are managed by the City and the rates are set by City bylaw. If you wish to obtain more information please phone (403)529-8176 or visit our website at <a href="https://www.medicinehat.ca">www.medicinehat.ca</a> and click on City Services to follow the links to the Utility Services Division.

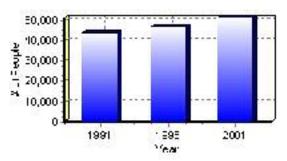


Medicine Hat City Hall

# **Population**

Total Population				
Population 2004*	51,249			
Population 2003*	51,249			
Population 2002*	51,249			
Population 2001**	51,250			
Population 2000*	50,152			
Population 1996**	46,783			
Population 1991**	43,625			
Population % change 1991-1996	6.75%			
Population % change 1996-2001	8.71%			
* Source: Official Population List, Alberta Municipal Affairs ** Source: Statistics Canada 1991, 1996, & 2001 Census				

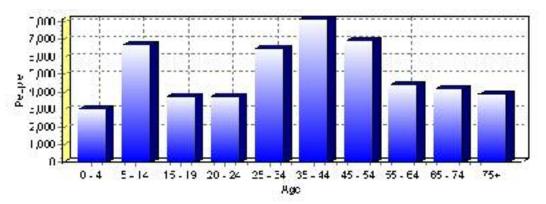
# **Total Population 1991-2001**



Population by Age and Gender	1996 Male	1996 Female	1996 Total	2001 Male	2001 Female	2001 Total
Age 0 - 4	1,530	1,380	2,910	1,515	1,515	3,030
Age 5 - 14	3,400	3,160	6,560	3,470	3,185	6,655
Age 15 - 19	1,715	1,710	3,425	1,925	1,825	3,750
Age 20 - 24	1,575	1,620	3,195	1,890	1,870	3,760
Age 25 - 34	3,305	3,320	6,625	3,325	3,180	6,505
Age 35 - 44	3,890	3,870	7,760	4,015	4,135	8,150
Age 45 - 54	2,490	2,630	5,120	3,405	3,510	6,915
Age 55 - 64	1,835	2,030	3,865	2,055	2,345	4,400
Age 65 - 74	1,795	2,225	4,020	1,955	2,220	4,175
Age 75 and older	1,300	2,005	3,305	1,535	2,360	3,895
Total All Persons	22,840	23,940	46,780	25,090	26,160	51,250
0 0 0 0 0 0 0 0 0 0 0 0 0 0 0 0 0 0 0 0						

Source: Statistics Canada 1996 & 2001 Census (numbers may not add up due to rounding)

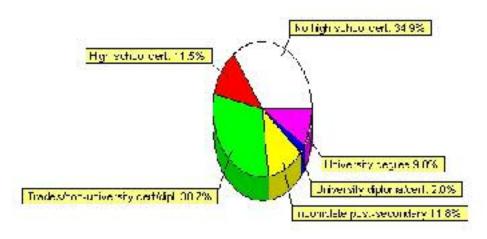
## **Medicine Hat Population by Age Group (2001)**



# **Education Statistics**

Highest level of schooling for Population 20yrs and older	2001	%
People without high school certificates	12,980	34.92%
People with high school certificates	4,290	11.54%
People with trades or non-university certificate or diploma	11,415	30.71%
People with post-secondary education (not completed)	4,400	11.84%
People with university diploma/certificate	740	1.99%
People with university degree	3,360	9.04%
Total Population 20 years and older	37,175	100.00%
Source: Statistics Canada 2001 Census (numbers may not add up due to rounding)		

## **Medicine Hat Highest Level of Schooling 2001**



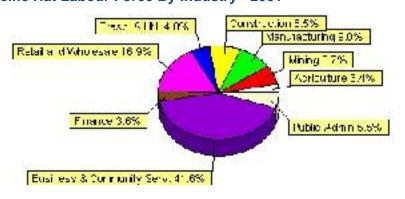
Population with Post Secondary Qualifications	1996	%	2001	%		
Agriculture and biological sciences	585	4.51%	645	4.14%		
Commerce, management and business administration	2,550	19.66%	3,435	22.03%		
Educational, recreational and counseling services	1,620	12.49%	1,855	11.89%		
Engineering and applied science tech. and trades	3,835	29.57%	4,345	27.86%		
Engineering and applied sciences	280	2.16%	345	2.21%		
Fine and applied arts	800	6.17%	850	5.45%		
Health professionals, science and technologies	1,985	15.30%	2,300	14.75%		
Humanities and related fields	340	2.62%	515	3.30%		
Mathematics and physical sciences	190	1.46%	250	1.60%		
Social sciences and related fields	770	5.94%	1,045	6.70%		
Other and/or no specialization	10	0.08%	20	0.13%		
Total people with post secondary qualifications	12,970	100.00%	15,595	100.00%		
Females with post-secondary qualifications	6,255	48.23%	7,945	50.95%		
Males with post-secondary qualifications	6,715	51.77%	7,650	49.05%		
Source: Statistics Canada 1996 & 2001 Census (numbers may not add up due to rounding)						

# **Labour Force**

Labour force by activity	1996	2001			
In the labour force, both sexes	24,340	27,410			
Not in the labour force, both sexes	12,360	13,515			
Total population 15 and over	36,700	40,925			
Employed, both sexes	22,460	25,880			
Unemployed, both sexes	1,875	1,530			
Participation rate, both sexes	66.00%	67.00%			
Unemployment rate, both sexes	8.00%	6.00%			
Source: Statistics Canada 1996 & 2001 Census (numbers may not add up due to rounding)					

Labour Force by Industry Division	1996	% of total	2001	% of total			
Agriculture	745	3.12%	925	3.41%			
Mining	1,335	5.60%	1,820	6.70%			
Manufacturing	1,870	7.84%	2,445	9.00%			
Construction	2,100	8.80%	2,305	8.49%			
Transportation. & Utilities	1,540	6.45%	1,315	4.84%			
Retail and Wholesale	4,510	18.90%	4,590	16.90%			
Finance	855	3.58%	990	3.64%			
Business & Community Services	8,935	37.45%	11,290	41.56%			
Public Administration	1,325	5.55%	1,490	5.48%			
Total All Industries	23,860	100.00%	27,165	100.00%			
Source: Statistics Canada 1996 & 2001 Census (numbers may not add up due to rounding)							

## Medicine Hat Labour Force By Industry - 2001



Labour Force by Major Occupational Groups		%	2001	%
Management occupations	2,030	8.51%	2,720	10.01%
Business, Finances and administrative occupations	3,390	14.21%	3,775	13.90%
Natural and applied sciences and related occupations	830	3.48%	1,135	4.18%
Health occupations	1,355	5.68%	1,500	5.52%
Occupations in social science; education; government and religion	1,300	5.45%	1,730	6.37%
Occupations in art; culture; recreation and sport	385	1.61%	535	1.97%

Sales and service occupations	7,550	31.64%	7,340	27.02%
Trades; transport; equipment operators and related occupations	4,065	17.04%	4,645	17.10%
Occupations unique to primary industry	1,460	6.12%	2,080	7.66%
Occupations unique to processing; manufacturing and utilities	1,495	6.27%	1,710	6.29%
Occupations not elsewhere classified	480	2.01%	245	0.90%
Total - All Occupations (major groups)	23,860	100.00%	27,165	100.00%
Females - All Occupations	11,055	46.33%	12,665	46.62%
Males - All Occupations	12,805	53.67%	14,505	53.40%
Source: Statistics Canada 1996 & 2001 Census (numbers may not add up	due to rou	nding)		

# Income

Family Income (Number of Families)	1996	%	2001	%		
less than \$19,999	950	8.26%	1,460	12.45%		
\$20,000 - \$39,999	3,370	29.30%	3,585	30.56%		
\$40,000 - \$59,999	3,075	26.74%	3,345	28.52%		
\$60,000 and over	4,105	35.70%	4,255	36.27%		
Total number of families	11,500	100.00%	12,645	107.80%		
Average family income \$54,164 \$60,930						
Median family income	\$47,973		\$52,910			
Source: Statistics Canada 1996 & 2001 Census (numbers may not add up due to rounding)						

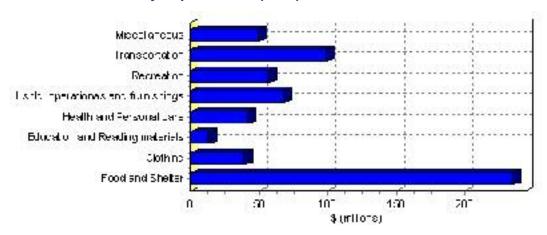
Household Income (Number of Households)	1996	%	2001	%	
less than \$19,999	4,300	23.30%	4,090	19.70%	
\$20,000 - \$39,999	5,390	29.21%	5,295	25.51%	
\$40,000 - \$59,999	4,050	21.95%	4,150	19.99%	
\$60,000 and over	1,530	8.29%	7,220	34.78%	
Total number of households	18,455	100.00%	20,760	100.00%	
Average household income	\$44,627		\$52,808		
Median household income	\$37,741		\$43,437		
Source: Statistics Canada 1996 & 2001 Census (numbers may not add up due to rounding)					

# **Family Expenditure**

Expenditure Category	1992	% of total	1996	% of total
Food and Shelter	\$184,756,995	37.28%	\$234,963,502	38.99%
Clothing	\$33,764,075	6.81%	\$39,569,009	6.57%
Education and Reading materials	\$10,361,025	2.09%	\$13,213,279	2.19%
Health and Personal care	\$30,931,705	6.24%	\$41,949,195	6.96%
Hshld. operationas and furnishings	\$54,477,170	10.99%	\$67,669,270	11.23%
Recreation	\$40,136,705	8.10%	\$56,569,052	9.39%
Transportation	\$101,501,555	20.48%	\$99,285,236	16.47%
Miscellaneous	\$39,528,670	7.98%	\$49,440,891	8.20%
Total Current Consumption	\$495,636,505	100.00%	\$602,659,434	100.00%
Total # of Households	16,980		18,456	
Average Consumption per Household	\$29,189		\$32,654	

Source: Statistics Canada Family Expenditure Survey 1992 & 1996 (numbers may not add up due to rounding).

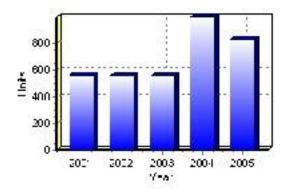
### **Medicine Hat Family Expenditures (1996)**



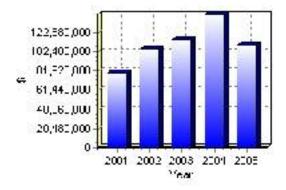
# **Building Permits**

Total Building Permit Values	2001	2002	2003	2004	2005	
Building Permits Value, Commercial	\$20,050,000	\$18,000,000	\$38,861,000	\$32,539,000	\$16,199,000	
Building Permits Value, Industrial	\$3,924,000	\$2,151,000	\$1,577,000	\$4,225,000	\$10,845,000	
Building Permits Value, Institutional	\$5,233,000	\$29,106,000	\$14,087,000	\$7,767,000	\$2,636,000	
Building Permits Value, Residential	\$50,416,000	\$55,236,000	\$59,942,000	\$97,002,000	\$79,281,000	
Building Permits Value, Total	\$79,623,000	\$104,493,000	\$114,467,000	\$141,533,000	\$108,961,000	
Total Housing Starts	564	557	553	997	830	
Source: Statistics Canada 2000-2004 Building Permits (numbers may not add up due to rounding)						

# **Total Housing Starts**



# **Value of Building Permits**



# **Dwellings**

Occupied Private Dwellings by Type	1996	% of total	2001	% of total
Apartments	3,085	16.72%	3,565	17.17%
Detached Duplexes	360	1.95%	465	2.24%
Movable Dwellings	670	3.63%	245	1.18%
Other single attached house	30	0.16%	15	0.07%
Row and semi-detached house	1,410	7.64%	2,025	9.75%
Single-detached house	12,900	69.90%	14,445	69.58%
Total number of occupied private dwellings	18,455	100.00%	20,760	100.00%
Private dwellings, owned	13,145	71.23%	14,615	70.40%
Private Dwellings, rented	5,310	28.77%	6,145	29.60%
Source: Statistics Canada 1996 & 2001 Census (numbers may not add up due to rounding)				

Private Dwellings by Period of Construction	# of Dwellings	% of total		
Period of construction, before 1946	2,180	10.50%		
Period of construction, 1946 - 1960	3,245	15.63%		
Period of construction, 1961 - 1970	2,725	13.13%		
Period of construction, 1971 - 1980	5,845	28.16%		
Period of construction, 1981 - 1990	3,095	14.91%		
Period of construction, 1991 - 2001	3,665	17.66%		
Total number of private dwellings constructed	20,755	100.00%		
Source: Statistics Canada 2001 Census (numbers may not add up due to rounding)				

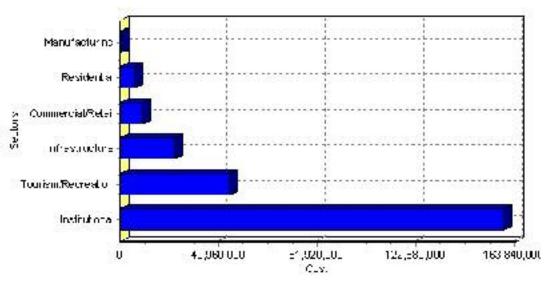
## **Projects**

### Summary of Projects in Medicine Hat as of September 2006

Project Sector	Number of Projects	Project Cost
Institutional	10	\$159,698,000
Tourism/Recreation	3	\$45,604,000
Infrastructure	1	\$22,500,000
Commercial/Retail	24	\$9,013,000
Residential	2	\$5,900,000
Manufacturing	1	\$400,000
Total	41	\$243,115,000

This inventory lists projects in Alberta that have recently been completed, are under construction, or are proposed to start construction. Not all projects are listed due to reasons of confidentiality and/or due to information not being available at the time of printing. Project data is obtained from public information sources, where possible, this data has been verified with the project proponent/developer, users of the Inventory may wish to confirm project data with the proponent/developer. The inventory does not breakdown project expenditures by any given year. The cost of a project is the value of expenditures expected over all phases of project construction, which may span over two or more years. Cost of projects listed in the Inventory are estimated values only. Source: Alberta Economic Development, 2004.

#### Value of Projects by Sector (as of September 2006)



Project Status	Number of Projects	Project Cost
Announced	2	\$10,200,000
Completed	9	\$2,818,000
Proposed	8	\$197,900,000
Under Construction	22	\$32,197,000
Total	41	\$243,115,000

This inventory lists projects in Alberta that have recently been completed, are under construction, or are proposed to start construction. Not all projects are listed due to reasons of confidentiality and/or due to information not being available at the time of printing. Project data is obtained from public information sources, where possible, this data has been verified with the project proponent/developer, users of the Inventory may wish to confirm project data with the proponent/developer. The inventory does not breakdown project expenditures by any given year. The cost of a project is the value of expenditures expected over all phases of project construction, which may span over two or more years. Cost of projects listed in the Inventory are estimated values only. Source: Alberta Economic Development, 2004.

### Largest Projects in Medicine Hat as of September 2006

Company Name	Project Description	Project Location	Project Cost	Construction Schedule	Status
Palliser Health Region	Medicine Hat Hospital Renovations	Medicine Hat	\$140,000,000	-	Proposed
City of Medicine Hat	Replacement Facility for Medicine Hat Arena	Medicine Hat	\$38,400,000	-	Proposed
City of Medicine Hat	Water Treatment Plant #5 Expansion and UV Addition	Medicine Hat	\$22,500,000	2005-2007	Under Construction
Medicine Hat Exhibition and Stampede	Cypress Centre Renovations	Medicine Hat	\$5,700,000	2005-2006	Announced
Cypress View Foundation	Cypress View Lodge Addition (Supportive Living Units)	Medicine Hat	\$5,100,000	-	Proposed
Medicine Hat Regional College	Capital Improvements 2006-2007	Medicine Hat	\$4,500,000	2006-2007	Announced
Medicine Hat Regional College	Power Engineering Technology Lab Upgrade and Re- location	Medicine Hat	\$3,800,000	-	Proposed
Medicine Hat Community Housing Society	Affordable Housing Centennial Project	Medicine Hat	\$3,800,000	-	Proposed
Palliser Health Region	Re - development and Expansion of Renal Dialysis Unit	Medicine Hat	\$2,500,000	-	Proposed
Medicine Hat Regional College	Building Improvements / Upgrades	Medicine Hat	\$2,200,000	-	Proposed

Disclaimer: Information in this profile has been provided from a variety of external sources. Although every effort has been made to ensure the accuracy, currency and reliability of the content and data, AlbertaFirst.com Ltd. accepts no responsibility in this regard.

<sup>©</sup> AlbertaFirst.com Ltd., 2006.