#### Preview of Products and Services, 2006 Census of Population: Standard data products

	Population and dwelling counts	Highlight tables	Analysis series
Major characteristics	Along with a selected set of geography products that will be made available (see separate entry for Geography products), the 2006 Census will provide a set of national overview tables (part of the Highlight tables series) and <i>A National Overview</i> publication. These two products present a geographic distribution of Canada's population and dwelling counts at various levels of geography.	Beginning with the population and dwelling counts, these tables will be available for each of the eight major releases. Available on each official day of release they will present information highlights by topic via key indicators for various levels of geography. For example, these will include percent distributions and percentage change from 2001. The tables allow users to perform simple rank and sort functions.	This series, launched via <i>The Daily</i> , for each of the eight major releases, includes a number of comprehensive analytical articles which will supplement day of release information. These catalogued articles provide an analytical perspective on 2006 Census topics. There are plans to complement these articles, where applicable, with animated vignettes and/or thematic maps.
What's new?	<ul> <li>National overview tables (part of the Highlight tables series) available to download into a comma- separated ASCII format (CSV) option.</li> </ul>	<ul> <li>Expansion from 2001 based on ongoing consultation and research (i.e., new indicators, additional geographies, etc.).</li> <li>Available to download into a comma-separated ASCII format (CSV) option.</li> <li>Graphing capabilities for selected geographies and tables.</li> </ul>	<ul> <li>Where possible and/or applicable - plan to produce additional articles beyond those provided on day of release as additional data becomes available such as mobility and migration and housing and shelter costs.</li> </ul>
Geography	Levels of geography for both the national overview tables (part of the Highlight tables series) and the national overview publication:  Canada, province and territory, federal electoral district (FED) (2003 Representation Order), census metropolitan area/census agglomeration (CMA/CA) and their zones of influence, census division/census subdivision (CD/CSD), urban area (UA), designated place (DPL), statistical area classification (SAC).  As well, for the national overview tables (part of the Highlight tables series): Forward sortation area (FSA) will be available July 17, 2007.	Proposed levels of geography:  Canada, province and territory, census metropolitan area/census agglomeration (CMA/CA), and their zones of influence (where applicable), census division (CD) and census subdivision (CSD).	Various levels of geography.
nternet access	National overview tables (part of the Highlight tables series) - available for free to all users via the Internet:  Hypertext Mark-up Language (HTML) format.  Print-friendly format.  Comma-separated ASCII format (CSV).	Available for free to all users via the Internet:  Hypertext Mark-up Language (HTML) format. Print-friendly format. Comma-separated ASCII format (CSV).	Available for free to all users via the Internet:  Hypertext Mark-up Language (HTML) format.  PDF format.
Other delivery methods	A National Overview: Population and Dwelling Counts, 2006 Census (print publication).  Contact Statistics Canada's National Contact Centre at 1-800-263-1136 for more information.	Contact Statistics Canada's National Contact Centre at 1-800-263-1136 for more information.	Contact Statistics Canada's National Contact Centre at 1-800-263-1136 for more information.
Availability	Population and dwelling counts - National overview tables (part of the Highlight tables series) – March 13, 2007.  A National Overview: Population and Dwelling Counts, 2006 Census (print publication) – June 28, 2007.	From March 13, 2007 through May 1, 2008.	On and/or following each major day of release.
Price / Price range	Population and dwelling counts - National overview tables (part of the Highlight tables series) – available for free to all users via the Internet.  A National Overview: Population and Dwelling Counts, 2006 Census (print publication – June 28, 2007). CAN\$40.	Available for free to all users via the Internet:  Hypertext Mark-up Language (HTML) format. Print-friendly format. Comma-separated ASCII format (CSV).	Available for free to all users via the Internet:  Hypertext Mark-up Language (HTML) format.  PDF format.











#### Preview of Products and Services, 2006 Census of Population: Standard data products **Profiles** Print profile series Cumulative profile and release components opic-based tabulations Major This series of cross-tabulations will present a portrait of Canada based on the various census topics. They Provides a statistical overview of various geographic areas based on a number of detailed variables and/or Provides a statistical overview of various geographic areas will range in complexity and will be available for various levels of geography. A number of the tabulations will groups of variables. Release components will be available beginning with the Age and sex release and based on a number of detailed variables and/or groups of be available on day of release for each topic, while others will follow several months later. Content varies 'built-upon/appended to' throughout the release cycle. Together they will form the complete cumulative variables in a publication series format. characteristics from: profile (approximately 1,700 data lines). A simple overview of the country. Census division/census subdivision (CD/CSD) profile Simple to more complex cross-tabulations. Census metropolitan area/census agglomeration Current and previous census data. (CMA/CA), census tract (CT) profile series. Approximately 500 data lines. Visit the topic-based tabulations page at www12.statcan.ca/english/census06/data/topics/Index.cfm for Visit the cumulative profile and release components page at Nothing new to report for this product What's new? www12.statcan.ca/english/census06/data/profiles/release/Index.cfm for a content preview of the tables a content preview of the tables to be released from the 2006 Census. Standardization of variable content where possible. to be released from the 2006 Census. Census metropolitan area/census agglomeration (CMA/CA) – available free to general public via the Streamlined and better integrated content to promote tables for which there is a more prominent Plan to release the complete cumulative profile for all levels of geography shortly following the last of Better designed set of comprehensive tabulations to be more easily viewed and accessed from the the eight major releases (i.e., 2nd quarter 2008). Content now better integrated with other profile-type products. Release component available on major days of release, starting with the Age and sex release at the Census division/census subdivision (CD/CSD). Various levels of geography (dependent on type of tabulation - some available on day of release and some Geography following levels of geography: Census metropolitan area/census agglomeration Canada, province and territory, federal electoral district (FED) (2003 Representation Order), census (CMA/CA), census tract (CT). Canada, province and territory, federal electoral district (FED) (2003 Representation Order), census metropolitan area/census agglomeration (CMA/CA), census division/census subdivision (CD/CSD) and metropolitan area/census agglomeration (CMA/CA), census division/census subdivision (CD/CSD), census census tract (CT). tract (CT), forward sortation area (FSA), dissemination area (DA). Release component available following major days of release, starting with the Age and sex release: Forward sortation area (FSA), dissemination area (DA), urban area (UA), designated place (DPL). Complete cumulative profile for all levels of geography available shortly following the last of the eight major releases (i.e., May, 2008). Cumulative dissolved census subdivision (CSD) profile (i.e., municipalities that underwent boundary changes/amalgamation between 2001 and 2006) - following the last of the eight major releases (i.e., 3rd quarter 2008). Available for free to all users via the Internet: Offered through the Statistics Canada online catalogue listing Available for free to all users via the Internet: Canada, province and territory and census metropolitan area/census agglomeration (CMA/CA), and Census metropolitan area/census agglomeration (CMA/CA). only - to purchase for a fee. Internet access where possible, selected census divisions/census subdivisions (CD/CSD). Please note that there may Copies available for use on site in libraries. Pre-determined key stakeholders and partners will be provided with varying expanded Internet access be tabulations at these levels of geography that have been deemed too complex for 'general public privileges in order to obtain lower levels of geography, all geographies and additional format (Beyond 20/20) for free. For this subset, the general public will be directed to the Statistics Canada online Pre-determined key stakeholders and partners will be provided with varying expanded Internet access catalogue listing to purchase for a fee. Please note that a number of libraries across the country will privileges in order to obtain additional tabulations at no charge (i.e., more complex, lower levels of have expanded Internet access privileges and therefore, access for the general public on site. geography, additional format - Beyond 20/20). For this subset of tabulations, the general public will be directed to the Statistics Canada online catalogue listing to purchase for a fee. Please note that a number of libraries across the country will have expanded Internet access privileges and therefore, access for the general public on site. Not available Various electronic formats (i.e., Beyond 20/20) Various electronic formats (i.e., Beyond 20/20). Other delivery Contact Statistics Canada's National Contact Centre at 1-800-263-1136 for more information. Contact Statistics Canada's National Contact Centre at 1-800-263-1136 for more information. methods April 16, 2009. From July 17, 2007 through 3rd quarter 2008. Some available on day of release and some to follow Release components available from July 17, 2007 through May 29, 2008. **A**vailability throughout the dissemination cycle. Complete cumulative profile (all levels of geography) available May 29, 2008. Cumulative dissolved census subdivisions profile available 3rd quarter 2008.

Some tables are available for free to all users via the Internet, while others are available for a fee (prices

vary according to the level of geography and format) - see note above under 'Internet access'.





Price / Price range





Some tables are available for free to all users via the Internet, while others are available for a fee (prices

vary according to the level of geography and format) - see note above under 'Internet access'.



CAN\$70 to 335.

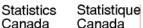
## Preview of Products and Services, 2006 Census of Population: Specialized products

	Community profiles	Aboriginal population profile	Federal electoral district profile
Major characteristics	Provides a statistical overview of all Canadian communities based on a number of variables and/or groups of variables. Profile components will be available for each of the eight major releases, beginning with the first release (Population and dwelling counts) and 'built-upon/appended to' throughout the release cycle. It will consist of approximately 200 data lines in total. A mapping feature is available for viewing the location of a community within Canada and a graphing capability enables the user to view the data using figures such as bar charts and/or pie charts.	Provides a specific statistical overview based on a number of variables and/or groups of variables for the Aboriginal identity population for various communities in Canada where the Aboriginal identity population is at least 250 persons.  Aboriginal identity refers to those persons who reported identifying with at least one Aboriginal group, that is, North American Indian, Métis or Inuit, and/or those who reported being a Treaty Indian or a Registered Indian, as defined by the <i>Indian Act</i> of Canada, and/or those who reported they were members of an Indian Band or First Nation.  This product will be released in two phases. The first portion of information will be disseminated with the official Aboriginal release on January 15, 2008 and will include data releases up to and including the Aboriginal release. The final portion will follow the last release of Income (2nd quarter 2008). The product will include approximately 200 data lines. A mapping feature is available for viewing the location of a community within Canada.	Provides a statistical overview based on a number of variables and/or groups of variables for the 308 federal electoral districts (FEDs) within Canada (2003 Representation Order).  The product will include approximately 200 data lines and will be available following the last of the eight major releases (i.e., Income, 2nd quarter 2008). A mapping feature is available for viewing the location of a federal electoral district (FED) within Canada.
What's new?	<ul> <li>Ability to compare any two regions found within the community profiles.</li> <li>Ability to build a 'custom view'.</li> <li>Possible expansion of content.</li> <li>Option to initiate 'new search' from every page.</li> <li>A download to comma-separated ASCII format (CSV) option.</li> <li>Print-friendly format.</li> <li>Improved mapping capabilities.</li> </ul>	<ul> <li>Ability to compare any two regions found within the Aboriginal population profile.</li> <li>Ability to build a 'custom view'.</li> <li>Possible expansion of content.</li> <li>Option to initiate 'new search' from every page.</li> <li>A download to comma-separated ASCII format (CSV) option.</li> <li>Print-friendly format.</li> <li>Improved mapping capabilities.</li> </ul>	<ul> <li>Possible expansion of content.</li> <li>A download to comma-separated ASCII format (CSV) option.</li> <li>Print-friendly format.</li> <li>Additional functionality being considered.</li> <li>Improved mapping capabilities.</li> </ul>
Geography	Canada, province and territory, census metropolitan area/census agglomeration (CMA/CA), census division/census subdivision (CD/CSD), dissolved census subdivision (CSD), health region (available late 2008).	Canada, province and territory, selected census metropolitan area/census agglomeration (CMA/CA), census division/census subdivision (CD/CSD), dissolved census subdivision (CSD), designated place (DPL), health region (available late 2008).	Federal electoral district (FED) (2003 Representation Order).
Internet access	Available for free to all users via the Internet:  Hypertext Mark-up Language (HTML) format. Print-friendly format. Comma-separated ASCII format (CSV).	Available for free to all users via the Internet:  Hypertext Mark-up Language (HTML) format. Print-friendly format. Comma-separated ASCII format (CSV).	Available for free to all users via the Internet:  Hypertext Mark-up Language (HTML) format. Print-friendly format. Comma-separated ASCII format (CSV).
Other delivery methods	Contact Statistics Canada's National Contact Centre at 1-800-263-1136 for more information.	Contact Statistics Canada's National Contact Centre at 1-800-263-1136 for more information.	Contact Statistics Canada's National Contact Centre at 1-800-263-1136 for more information.
Availability	March 13, 2007 through May 1, 2008.	Phase 1 release: data up to and including official Aboriginal release, January 15, 2008. Phase 2 release: following the last major release (i.e., Income), 2nd quarter 2008.	2nd quarter 2008.
Price / Price range	Available for free to all users via the Internet:  Hypertext Mark-up Language (HTML) format. Print-friendly format. Comma-separated ASCII format (CSV).	Available for free to all users via the Internet:  Hypertext Mark-up Language (HTML) format. Print-friendly format. Comma-separated ASCII format (CSV).	Available for free to all users via the Internet:  Hypertext Mark-up Language (HTML) format. Print-friendly format. Comma-separated ASCII format (CSV).











## Preview of Products and Services, 2006 Census of Population: Specialized products

	Census trends	Special interest profile	Public use microdata files (PUMFs)
Major characteristics	This new product will present a series of summary data trends spanning the 2006, 2001 and 1996 censuses. The product is designed to facilitate the analysis and comparison of the changing demographic and socio-economic composition of selected geographic areas across Canada. Summary data trends will include percentage distributions and percentage change.  This product will be released in two phases. The first set of summary data trends will be released on December 4, 2007 and the final portion will be released in the 2nd quarter 2008. The product will include approximately 85 key data indicators.	This new product will present data for specific census topics and population groups according to selected demographic, cultural, and socio-economic characteristics. These detailed 'profile-type' tables expand the analytical depth of basic census information.  Potential special interest profiles include:  Ethnic groups. Aboriginal peoples. Youth. Seniors. Occupation. Industry.	The census microdata files provide unique access to a small sample of non-aggregated data. They contain samples of anonymous responses to the 2006 Census questionnaire. The files have been carefully scrutinized to ensure the complete confidentiality of the individual responses.  The PUMF user can group and manipulate these variables to suit data and research requirements. Tabulations excluded from other census products can be created or relationships between variables can be analysed using different statistical tests. The PUMF provides access to a comprehensive social and economic database about Canada and its people.  Most of the subject matter covered by the census is included in the microdata files. To ensure the respondents' anonymity, geographic identifiers will be restricted to provinces/territories and large census metropolitan areas.
What's new?	<ul> <li>New product for 2006.</li> <li>A download to comma-separated ASCII format (CSV) option.</li> <li>Print-friendly format.</li> <li>Additional functionality being considered.</li> <li>Ability to compare data trends for geographic areas.</li> </ul>	<ul> <li>New product for 2006.</li> <li>A download to comma-separated ASCII format (CSV) option.</li> <li>Print-friendly format.</li> </ul>	<ul> <li>Number of files to be produced, specific content, format and levels of geography available - to be determined.</li> </ul>
Geography	Canada, province and territory, census metropolitan area/census agglomeration (CMA/CA), selected census subdivision (CSD).	Canada, province and territory, census metropolitan area/census agglomeration (CMA/CA).	To be determined.
Internet access	Available for free to all users via the Internet:  Hypertext Mark-up Language (HTML) format. Print-friendly format. Comma-separated ASCII format (CSV).	Available for free to all users via the Internet:  Hypertext Mark-up Language (HTML) format. Print-friendly format. Comma-separated ASCII format (CSV).	Offered through the Statistics Canada online catalogue listing only (for fee).
Other delivery methods	Contact Statistics Canada's National Contact Centre at 1-800-263-1136 for more information.	Contact Statistics Canada's National Contact Centre at 1-800-263-1136 for more information.	To be determined.
Availability	Phase 1 release: data up to and including official release of Languages; Mobility; Immigration/Citizenship; etc., December 4, 2007.  Phase 2 release: additional data up to and including the last major release of Income (2nd quarter 2008).	From 4th quarter 2008 through 1st quarter 2009.	To be determined.
Price / Price range	Available for free to all users via the Internet:  Hypertext Mark-up Language (HTML) format. Print-friendly format. Comma-separated ASCII format (CSV).	Available for free to all users via the Internet:  Hypertext Mark-up Language (HTML) format. Print-friendly format. Comma-separated ASCII format (CSV).	To be determined.











# Preview of Products and Services, 2006 Census of Population: Specialized products

	Census tract (CT) profiles	Special CD-ROMs	Teacher's kits
Major characteristics	Census tract (CT) profiles provide 2006 Census data for census tracts. Census tracts are small, relatively stable geographic areas that are located in census metropolitan areas (CMAs) and larger census agglomerations (CAs) and usually have a population of 2,500 to 8,000.  These profiles contain free information for all census tracts in Canada. Search capabilities such as by postal code and a mapping application assist the user in finding a census tract of interest. A graphing capability enables the user to view the data using figures such as bar charts and/or pie charts. Additional information on data quality indexes and definitions is also available.	Two special CD-ROM products will be produced to meet the specific needs of selected user communities. The following CD-ROM products contain detailed standard topic-based tabulations:  Aboriginal Peoples of Canada. Portrait of official language communities in Canada.	This kit provides teachers with innovative classroom materials involving the results of the 2006 Census. Activities are available for elementary, intermediate and secondary schools, are classroom-ready, and have been classroom-tested by professional educators. Minimal preparation time is required.  Activities are grouped according to subject, using census terminology. For example, activities one to three deal with population counts, the first variable released for the 2006 Census.  The 2006 Census results teacher's kit activities are appropriate for the following subjects: English, Mathematics, Art, Social Sciences, Geography, History, Family Studies and Informatics. Suggested grade levels are indicated on each activity and all necessary tables, charts, graphs and data are included.
What's new?	<ul> <li>New product for 2006.</li> <li>Option to search using a postal code or GeoSearch2006.</li> <li>A download to comma-separated ASCII format (CSV) option.</li> <li>Print-friendly format.</li> <li>Mapping capabilities.</li> </ul>	Nothing new to report for this product.	To be determined.
Geography	Province (PR), census metropolitan area/census agglomeration/census tract (CMA/CA/CT).	For selected geographies.	Not applicable.
Internet access	Available for free to all users via the Internet:  Hypertext Mark-up Language (HTML) format. Print friendly format. Comma-separated ASCII format (CSV).	Offered through the Statistics Canada online catalogue listing only (for fee).	The activities are produced in both HTML and PDF formats.
Other delivery methods	Contact Statistics Canada's National Contact Centre at 1-800-263-1136 for more information.	CD-ROM only. Contact Statistics Canada's National Contact Centre at 1-800-263-1136 for more information.	Contact Statistics Canada's National Contact Centre at 1-800-263-1136 for more information.
Availability	July 17, 2007 through May 1, 2008.	1st quarter, 2008.	1st quarter, 2008.
Price / Price range	Available for free to all users via the Internet:  Hypertext Mark-up Language (HTML) format. Print friendly format. Comma-separated ASCII format (CSV).	CAN\$65.	Available for free to all users via the Internet:  Hypertext Mark-up Language (HTML) format.  PDF format.









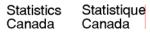


	Preview of Products and Services, 2006 Census of Population: Reference products			
	Preview of products and services	Dictionary	Technical reports	Reference guides
M <sub>ajor</sub> characteristics	Provides a complete overview of the proposed products and services that will be released based on the 2006 Census results. Information (where applicable) will include major characteristics and content, 'What's new?' in comparison to 2001, levels of geography, availability/delivery methods, release timeframe and pricing.  Regular updates will be made to this product throughout the census dissemination cycle.	Provides a reference perspective of every aspect of the Census of Population and Census of Agriculture along with an overview of every phase of the census, from content determination to data dissemination with focus on the changes from 2001. As well as including detailed definitions of Census of Population concepts, universes, variables and geography, it also contains historical information to facilitate the comparison of variables between census years.	There will be two formalized technical reports produced for the 2006 Census: Sampling and Weighting, and Coverage. The content of these reports are aimed at moderate and sophisticated users.  The Sampling and Weighting technical report will present the method of sampling and weighting used in the 2006 Census as well as its effect on the results. This report identifies bias, discrepancies observed and explains the probable causes.  The Coverage technical report will present the coverage errors which occurred when persons or dwellings were missed by the 2006 Census or enumerated in error. Coverage errors are one of the most important types of error, since they affect not only the accuracy of the counts of the various census universes, but also the accuracy of all of the census data describing the characteristics of these universes.	Provides information that enables users to effectively use, apply and interpret data from the 2006 Census. Each guide contains definitions and explanations on census concepts, data quality and historical comparability. Additional information will be included for specific variables to help general users better understand the concepts and questions used in the census.
What's new?	<ul> <li>Exclusively an Internet product for 2006 - no longer available in a formalized print format (i.e., newsletter publication); however, PDF formats available via the Internet.</li> <li>Now an incrementally updated product – as details regarding products and services become finalized, updates/additions will be made.</li> <li>The traditional census catalogue will not be produced for 2006. Users are encouraged to make use of the Statistics Canada online catalogue.</li> <li>The census standard products stubsets document will not be offered as a formalized product for 2006.</li> </ul>	<ul> <li>The traditional census dictionary and census handbook have been merged into one comprehensive product for 2006 under the title of the dictionary.</li> <li>Internet version of the dictionary will be released in an incremental multiphased approach:         <ul> <li>Phase 1: geography variables.</li> <li>Phase 2: remaining variables.</li> <li>Phase 3: traditional handbook content with more emphasis on changes for 2006.</li> <li>Phase 4: appendices.</li> </ul> </li> <li>Formalized print publication will be produced later in the dissemination cycle (2nd guarter 2008).</li> </ul>	Two formalized technical reports will be produced for 2006: Sampling and Weighting, and Coverage.  Additional existing 2001 Census technical reports will be replaced with reference guides to be released around the major days of release.	<ul> <li>Product has been renamed from user guides to reference guides.</li> <li>The additional existing 2001 Census technical reports, other than Sampling and Weighting, and Coverage, will be produced as reference guides to be released around the applicable major day of release.</li> <li>More detailed reference guides will be produced for variables where significant content change was made in 2006, namely, education and income.</li> </ul>
Geography	Not applicable.	Not applicable.	Not applicable.	Not applicable.
Internet access	Available for free to all users via the Internet:  Hypertext Mark-up Language (HTML) format. PDF formats (8.5x11 and 11x17).	Available for free to all users via the Internet:  Hypertext Mark-up Language (HTML) format. Print-friendly format. PDF format.	Available for free to all users via the Internet:  Hypertext Mark-up Language (HTML) format. Print-friendly format.	Available for free to all users via the Internet:  Hypertext Mark-up Language (HTML) format. Print-friendly format.
Other delivery methods	Contact Statistics Canada's National Contact Centre at 1-800-263-1136 for more information.	Print publication and/or contact Statistics Canada's National Contact Centre at 1-800-263-1136.	Contact Statistics Canada's National Contact Centre at 1-800-263-1136 for more information.	Contact Statistics Canada's National Contact Centre at 1-800-263-1136 for more information.
Availability	October 17, 2006 through 2008.	Internet version: Phase 1: geography variables/definitions (February 14, 2007). Phase 2: remaining variables (May 8, 2007): The education questions on the census underwent substantial changes for 2006. Definitions and concepts are currently being developed. Census dictionary information on the topic of education will appear in the fall of 2007. Phase 3: traditional handbook content with more emphasis on changes for 2006 (fall, 2007). Phase 4: appendices (fall, 2007).	Two formalized technical reports: Sampling and Weighting (4th quarter 2008), and Coverage (4th quarter 2009).	October 12, 2007: Housing and dwelling characteristics October 31, 2007: Families Remaining guides to be released around the applicable major day of release.
Price / Price range	Available for free to all users via the Internet:  Hypertext Mark-up Language (HTML) format.  PDF format.	Print publication: 2nd quarter 2008.  Available for free to all users via the Internet:  Hypertext Mark-up Language (HTML) format.  Print-friendly format.  PDF format.  Print publication – CAN\$27.	Available for free to all users via the Internet:  Hypertext Mark-up Language (HTML) format. Print-friendly format.	Available for free to all users via the Internet:  Hypertext Mark-up Language (HTML) format. Print-friendly format.











	Preview of Products and Services, 2006 Census of Population: Geography products				
		Reference			
	Supporting information	Illustrated Glossary	Geography Catalogue		
Major characteristics	A wide variety of geographic reference material is available to assist users in understanding and making use of geography products, data and concepts. These include: reference and user guides, geography working papers, concepts, and a catalogue of geography products and services. Most geography products include comprehensive reference and/or user guides that describe the content and application of the product, and include data quality statements, record layouts, and other information.	The Illustrated Glossary is a tool that can help users take full advantage of census data, by providing an understanding of the terms related to geographic concepts, infrastructure, products and services. Geography is important to the national statistical system. Well-defined geographic areas provide the framework for the collection, presentation and analysis of data. Visitors to the census site can access the illustrated glossary which presents geographic concepts, products and services, as well as links to online tutorials and detailed definitions. To view the glossary, go to the census geography area on the Statistics Canada website.	This product provides information about the geographic products and services offered by Statistics Canada. It contains short descriptions of the products and services, along with the most current information on availability and prices.		
What's new?	Nothing new to report for this product.	Nothing new to report for this product.	Nothing new to report for this product.		
Geography	Not applicable.	Not applicable.	Not applicable.		
Internet access	Available for free to all users via the Internet (i.e., included within products and under 'Reference material' link):  Hypertext Mark-up Language (HTML) format.  PDF format.  Print-friendly format.	Available for free to all users via the Internet (i.e., included within products and under 'Reference material' link):  Hypertext Mark-up Language (HTML) format.	Available for free to all users via the Internet (i.e., included within products and under 'Reference material' link):  Hypertext Mark-up Language (HTML) format.  PDF format.  Print-friendly format.		
Other delivery methods	Contact Statistics Canada's National Contact Centre at 1-800-263-1136 for more information.	Contact Statistics Canada's National Contact Centre at 1-800-263-1136 for more information.	Contact Statistics Canada's National Contact Centre at 1-800-263-1136 for more information.		
Availability	New content and updates will be made available beginning with the release of the geography-specific census products (i.e., September 29, 2006) through to the end of the dissemination cycle.	March 13, 2007.	March 13, 2007 – First edition  November 22, 2007 – Final edition		
Price / Price range	Available for free to all users via the Internet:  Hypertext Mark-up Language (HTML) format. PDF format. Print-friendly format.	Available for free to all users via the Internet:  Hypertext Mark-up Language (HTML) format.	Available for free to all users via the Internet:  Hypertext Mark-up Language (HTML) format.  PDF format. Print-friendly format.		

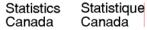




	Preview of Products and Services, 2006 Census of Population: Geography products					
		$M_{aps}$				
	Reference maps	Thematic maps	GeoSearch2006			
Major characteristics	Reference maps show the location of the geographic areas for which census data are tabulated and disseminated. The maps display the boundaries, names and codes of standard geographic areas, as well as physical features, such as roads, railroads, coastlines, rivers and lakes.  The Standard Geographical Classification Volume II (print version) will also be available.	A thematic map shows the spatial distribution of one or more specific data themes for standard geographic areas. The map may be qualitative in nature (e.g., predominant farm types) or quantitative (e.g., percentage population change). New thematic maps are available with each census major release.	GeoSearch2006 is a map-based Internet tool that allows users to find a place in Canada, see it on a map, and obtain basic geographic population and dwelling data for that place. Users can click and zoom on a map of Canada or they can search by place name, street name, street intersection or postal code.			
What's new?	<ul> <li>The census division/dissemination area (CD/DA) reference map series has been replaced by the census subdivision/dissemination area (CSD/DA) reference map series.</li> <li>All reference maps will be in colour and no larger than 36 inches.</li> </ul>	Nothing new to report for this product.	<ul> <li>Improved searching capabilities.</li> <li>Functionality for creating thematic maps, updated with each census major release.</li> <li>Links to reference maps and the 2006 Community Profiles.</li> </ul>			
Geography	Census subdivision/dissemination area (CSD/DA), census metropolitan area and census agglomeration area/census tract (CMA, CA/CT), census tract/dissemination area (CT/DA), non-tracted census agglomeration area/dissemination area (CA/DA).  National maps showing census metropolitan area and census agglomeration (CMA/CA), census division (CD), census division and economic region (CD/ER), federal electoral district (FED) (2003 Representation Order) and statistical area classification (SAC).  Standard Geographical Classification maps for Canada, province and territory, census	Three standard thematic map series are available:  National – by census division (CD).  Regional – by census subdivision (CSD).  Census Metropolitan Areas – by census tract (CT).	Canada, province and territory, federal electoral district (FED) (2003 Representation Order), census division (CD), census subdivision (CSD), economic region (ER), census metropolitan area/census agglomeration (CMA/CA), census tract (CT), dissemination area (DA), designated place (DPL), urban area (UA), dissemination block (DB), forward sortation area (FSA).			
Internet access	division (CD), census subdivision (CSD).  All maps are available for free to all users via the Internet in PDF format.	Available for free to all users via the Internet:  PDF format. Print-friendly format.	Available for free to all users via the Internet.			
Other delivery methods	'Print on demand' service available, for fee. Contact Statistics Canada's National Contact Centre at 1-800-263-1136 for more information.  The Standard Geographical Classification Volume II (print version) will also be available.	Contact Statistics Canada's National Contact Centre at 1-800-263-1136 for more information.	Not applicable.			
Availability	October 18, 2006 – Standard Geographical Classification Volume II maps (PDF) available via the Internet.  January 16, 2007 – All maps will be available via the Internet in PDF format. Standard Geographic Classification Volume II (print version).  March 13, 2007 – Updated maps, which include urban area (UA) and designated place (DPL), will be available via the Internet in PDF format.	March 13, 2007.	February 14, 2007 (without population and dwelling counts – geographic framework only).  March 13, 2007 (with population and dwelling counts).			
Price / Price range	All maps are available for free in PDF format via the Internet.  Standard Geographical Classification Vol. II (print format) CAN\$135.  'Print on demand' service available, for fee. Contact Statistics Canada's National Contact Centre at 1-800-263-1136 for more information.	Available for free to all users via the Internet: PDF format. Print-friendly format.	Available for free to all users via the Internet.			









	Preview of Products and Services, 2006 Census of Population: Geography products					
		Digital geographic files				
	Cartographic boundary files	Digital boundary files	Road network file	Road network and geographic Attribute Files		
Major characteristics	Cartographic boundary files present standard census geographic areas with coastlines and shorelines on the perimeter of Canada's landmass, including major islands. The files also include a water layer with other selected water features. The cartographic boundary files provide a framework for mapping and spatial analysis and are traditionally used with commercially available geographic information systems (GIS) or other mapping software.	Digital boundary files present the boundaries used for the 2006 Census. They often extend as straight lines into bodies of water. They provide a framework for mapping and spatial analysis and are traditionally used with commercially available geographic information systems (GIS) or other mapping software. The files may not be suitable for mapping or display where realistic shoreline is required.	The road network file (RNF) contains a digital road layer for Canada. The road layer includes roads, with road names, type, direction and address ranges.	The Road Network and Geographic Attribute File (RNGAF) is a digital representation of Canada's national road network, containing information such as street name, type, direction, address range and road rank. Address ranges are largely dwelling-based and occur mainly in urban centres of Canada. Also included on each side of every road arc are identification names and codes for the following levels of geography:  province/territory; census subdivision; census metropolitan area; census agglomeration; census tract. Roads are ranked according to four levels of detail, suitable for mapping at small to medium scales. The RNGAF provides cartographic reference features in the production of thematic maps using the 2006 Census Boundary Files. The positional accuracy of the RNGAF does not support cadastral, surveying, digitizing or engineering applications. The RNGAF is in latitude/longitude coordinates based upon the North American Datum of 1983 (NAD83). A reference guide is available (92-155-GIE).		
What's new?	<ul> <li>Canada, province and territory, census division (CD), census subdivision (CSD), economic region (ER), census metropolitan area/census agglomeration (CMA/CA), census consolidated subdivision (CCS), will be available for free from the Internet.</li> <li>Available in GML, MapInfo<sup>®</sup> and ArcInfo<sup>®</sup> formats.</li> </ul>	<ul> <li>Canada, province and territory, census division (CD), census subdivision (CSD), economic region (ER), census metropolitan area/census agglomeration (CMA/CA) and census consolidated subdivision (CCS) will be available for free from the Internet.</li> <li>Available in GML, MapInfo<sup>®</sup> and ArcInfo<sup>®</sup> formats.</li> </ul>	Nothing new to report for this product.	New product for 2006. Replaces the 2001 Skeletal Road Network Files.     Available in GML, MapInfo® and ArcInfo® formats.		
Geography	Canada, province and territory, federal electoral district (FED) (2003 Representation Order), census division (CD), census subdivision (CSD), economic region (ER), census metropolitan area/census agglomeration (CMA/CA), census consolidated subdivision (CCS), census tract (CT), dissemination area (DA), designated place (DPL), urban area (UA), dissemination block (DB), forward sortation area (FSA).	Canada, province and territory, federal electoral district (FED) (2003 Representation Order), census division (CD), census subdivision (CSD), economic region (ER), census metropolitan area/census agglomeration (CMA/CA), census consolidated subdivision (CCS), census tract (CT), dissemination area (DA), designated place (DPL), urban area (UA), dissemination block (DB), forward sortation area (FSA).	Canada, province and territory.	Canada, province and territory.		
Internet access	Available for free to all users via the Internet: Canada, province and territory, census division (CD), census subdivision (CSD), economic region (ER), census metropolitan area/census agglomeration (CMA/CA), census consolidated subdivision (CCS). All other levels of geography will be available via Internet e-commerce for a fee.	Available for free to all users via the Internet: Canada, province and territory, census division (CD), census subdivision (CSD), economic region (ER), census metropolitan area/census agglomeration (CMA/CA), census consolidated subdivision (CCS). All other levels of geography will be available via Internet e-commerce for a	Available for free to all users via the Internet.	Available via Internet e-commerce for a fee.		
Other delivery methods	Contact Statistics Canada's National Contact Centre at 1-800-263-1136 for more information.	Contact Statistics Canada's National Contact Centre at 1-800-263-1136 for more information.	Contact Statistics Canada's National Contact Centre at 1-800-263-1136 for more information.	Contact Statistics Canada's National Contact Centre at 1-800-263-1136 for more information.		
Availability	October 18, 2006 – Files for Canada, province and territory, census division (CD), census subdivision (CSD), economic region (ER), census metropolitan area/census agglomeration (CMA/CA), census consolidated subdivision (CCS). February 14, 2007 – Files for federal electoral district (FED), census tract (CT), dissemination area (DA), dissemination block (DB). March 13, 2007 – Files for urban area (UA) and designated place (DPL). July 17, 2007 – File for forward sortation area (FSA).	October 18, 2006 – Files for Canada, province and territory, census division (CD), census subdivision (CSD), economic region (ER), census metropolitan area/census agglomeration (CMA/CA), census consolidated subdivision (CCS).  February 14, 2007 – Files for federal electoral district (FED), census tract (CT), dissemination area (DA), dissemination block (DB).  March 13, 2007 – Files for urban area (UA) and designated place (DPL).  July 17, 2007 – File for forward sortation area (FSA).	September 29, 2006.	March 13, 2007.		
Price / Price range	Available for free to all users via the Internet: Canada, province and territory, census division (CD), census subdivision (CSD), economic region (ER), census metropolitan area/census agglomeration (CMA/CA), census consolidated subdivision (CCS).  Accessibility and pricing (fee) under review for the other levels of geography: Federal electoral district (FED), census tract (CT), dissemination area (DA), designated place (DPL), urban area (UA), dissemination block (DB), forward sortation area (FSA).	Available for free to all users via the Internet:  Canada, province and territory, census division (CD), census subdivision (CSD), economic region (ER), census metropolitan area/census agglomeration (CMA/CA), census consolidated subdivision (CCS).  Accessibility and pricing (fee) under review for the other levels of geography: Federal electoral district (FED), census tract (CT), dissemination area (DA), designated place (DPL), urban area (UA), dissemination block (DB), forward sortation area (FSA).	Available for free to all users via the Internet.	CAN\$110 to 2,500.		





	Preview of Products and Services, 2006 Census of Population: Geography products					
		Attribute information products				
	GeoSuite	Geographic Attribute File	Postal code geography files			
Major characteristics	GeoSuite is a tool designed for query data retrieval and tabular output. It allows users to explore the links between all standard levels of geography and to obtain geographic codes, names, and population and dwelling counts.	Geographic Attribute File is an ASCII file which assigns each dissemination block (the basic geographical unit of census data dissemination) the codes and names of all higher geographic levels. The population and private dwelling counts (presented as total private dwellings and private dwellings occupied by usual residents) for all dissemination blocks are also represented.	The Postal Code Conversion File (PCCF) links the six-character postal codes to the standard 2006 Census geographic areas (such as dissemination areas, census tracts, and census subdivisions). By linking postal codes to the Statistics Canada geographic areas, users can obtain statistical data for the areas serviced by the postal codes. The PCCF also associates each postal code with a longitude and latitude coordinate to support mapping applications.			
			The Postal Codes by Federal Ridings File (PCFRF) update provides a link between the six-character postal codes and Canada's federal electoral districts (2003 Representation Order). A federal electoral district (FED) is any place or territorial area entitled to return a Member of Parliament (MP) to serve in the House of Commons and is commonly referred to as a federal riding.			
What's new?	A 'downloadable' version will be available from the Internet through e-commerce (i.e., users will have the ability to download for a fee).	<ul> <li>New product for 2006.</li> <li>A 'downloadable' version is available from the Internet through e-commerce (i.e., users will have the ability to download for a fee).</li> </ul>	<ul> <li>Improvements in record linkage methodology.</li> <li>Record level quality indicator now included.</li> <li>Postal Code Working Paper.</li> <li>Postal Code by Federal Riding File (PCFRF) available as an update to purchasers of the 2001 PCFRF product.</li> </ul>			
Geography	Canada, province and territory, federal electoral district (FED) (2003 Representation Order), census division (CD), census subdivision (CSD), economic region (ER), census metropolitan area/census agglomeration (CMA/CA), census consolidated subdivision (CCS), census tract (CT), dissemination area (DA), designated place (DPL), urban area (UA), dissemination block (DB).	Canada, province and territory, federal electoral district (FED) (2003 Representation Order), census division (CD), census subdivision (CSD), economic region (ER), census metropolitan area/census agglomeration (CMA/CA), census consolidated subdivision (CCS), census tract (CT), dissemination area (DA), designated place (DPL), urban area (UA), dissemination block (DB).	Canada, province and territory, federal electoral district (FED) (2003 Representation Order), census division (CD), census subdivision (CSD), economic region (ER), census metropolitan area/census agglomeration (CMA/CA), census consolidated subdivision (CCS), census tract (CT), forward sortation area (FSA), dissemination area (DA), designated place (DPL), urban area (UA), dissemination block (DB).			
Internet access	A 'downloadable' version of the CD-ROM product will be available from the Internet through e-commerce (i.e., users will have the ability to download for a fee).	Available via Internet e-commerce for a fee.	Not applicable.			
Other delivery methods	CD-ROM.  Contact Statistics Canada's National Contact Centre at 1-800-263-1136 for more information.	Contact Statistics Canada's National Contact Centre at 1-800-263-1136 for more information.	CD-ROM.  Contact Statistics Canada's National Contact Centre at 1-800- 263-1136 for more information.			
Availability	March 13, 2007 in conjunction with the release of the population and dwelling counts.	March 13, 2007.	October 19, 2007.			
Price / Price range	Both the CD-ROM and downloadable Internet version via e-commerce are available. CAN\$65.	CAN\$65.	Postal Code Conversion File (PCCF), CAN\$220 to 10,000.  Postal Codes by Federal Riding File (PCFRF), CAN\$510 to 2,500.  Postal Codes by Federal Riding File (PCFRF), Update CAN\$200 to 500.			





Preview of Products and Services, 2006 Census of Population: Custom Services					
			Semi-custom tabulations		
	Census custom tabulations	Semi-custom profiles	Target group profiles	Semi-custom cross tabulations	
Major characteristics	Custom tabulations from the 100% and 20% databases are available for census years 1971 to 2006. They are produced to meet the needs of individual users, according to their exact requirements in terms of content, geography,		standard topic-based tabulations for custom geographies or a fixed profestistics in a compact and easy to use format. The data content is similar toprofiles, target group profiles and semi-custom cross tabulations.		
	format and output medium. This includes the derivation of new variables and the creation of custom geographies. The flexibility of this tabulation type allows for the handling of many demanding and complex requests. Experienced census consultants are available to advise clients on the tabulation that will best suit their needs.	Semi-custom profiles replicate a fixed profile for custom geographies. This format allows for easy comparison of characteristics between geographies. The semi-custom profile content pertains to individuals, families, households, and dwellings. Additional costs apply for creation of custom geographies. See Custom Geography Services (based on a 20% sample). Available for 1971 and 1981 to 2006 Censuses.	Target group profiles replicate a fixed profile for a custom target group (such as a specific ethnic group or linguistic group). This format allows for easier analysis of the characteristics of a target group on its own. In addition to the target group, the geography desired can also be customized. The content pertains to the universe of individuals only (no family, household, or dwelling data are available). Additional costs apply for creation of the target group and for creation of any custom geographies. Note: target group profiles can only be created for the 1991 to 2006 censuses.	Semi-custom cross tabulations enable users to replicate the content of published topic-based tabulations (TBT) data for the geographic area(s) and output medium of their choice.  Some topic-based tabulations provide a simple overview of the country; others consist of three or four cross-tabulated variables; and still others are of special or analytic interest. Available for 1971 and 1981 to 2006 Censuses.	
What's new?	<ul> <li>Nothing new to report for this product.</li> </ul>	Nothing new to report for this product.	Nothing new to report for this product.	Nothing new to report for this product.	
Geography	Standard geography, as well as user-defined custom geographies.  Geographic levels available for place of work tabulations will vary depending on census year.	Standard geography, as well as user-defined custom geographies.	Standard geography, as well as user-defined custom geographies.	Standard geography, as well as user-defined custom geographies.	
Internet access	Not applicable.	Not applicable.	Not applicable.	Not applicable.	
Other delivery methods	Available in a variety of output media (print, CD-R and electronic data transfer). Contact Statistics Canada's National Contact Centre at 1-800-263-1136 for more information.	Available in a variety of output media (print, CD-R and electronic data transfer). Contact Statistics Canada's National Contact Centre at 1-800-263-1136 for more information.	Available in a variety of output media (print, CD-R and electronic data transfer). Contact Statistics Canada's National Contact Centre at 1-800-263-1136 for more information.	Available in a variety of output media (print, CD-R and electronic data transfer). Contact Statistics Canada's National Contact Centre at 1-800-263-1136 for more information.	
<b>A</b> vailability	Beginning July 17, 2007.	20% data – Beginning September 12, 2007.	20% data – Beginning September 12, 2007.	Beginning July 17, 2007.	
Price / Price range	The minimum price per table is CAN\$1,115. Custom tabulations are prepared on a full cost-recovery basis. The price includes all consultation, computer processing and other costs incurred in their development and production.	The base price of a semi-custom tabulation is CAN\$305 plus area cost. Semi-custom tabulations are prepared on a full cost-recovery basis. The final price includes all consultation, computer processing and other costs incurred in their development and production.	The base price of a semi-custom tabulation is CAN\$305 plus area cost. Semi-custom tabulations are prepared on a full cost-recovery basis. The final price includes all consultation, computer processing and other costs incurred in their development and production.	The base price of a semi-custom tabulation is CAN\$305 plus area cost. Semi-custom tabulations are prepared on a full cost-recovery basis. The final price includes all consultation, computer processing and other costs incurred in their development and production.	





Preview of Products and Services, 2006 Census of Population: Custom services				
	Geocoding service	Geography custom services	Geography custom mapping	
Major characteristics	The Geocoding service allows users to define their own geographic areas of study (user-defined areas or aggregations of standard census geographic areas) for census data tabulations. This custom geography is produced from the aggregation of blocks, or where necessary, block-faces within the road network file coverage. Confidentiality constraints apply where necessary.	The geography custom services are available to produce non-standard geographic products. Examples include alternative packaging of geographic files, special data retrievals, manipulations, and merges using any of the geography computer files (postal codes, cartographic boundary files, digital boundary files, road network files and road network and geographic attribute files).	Provides users with the ability to have thematic maps and other maps, specially designed and produced to meet client needs.	
What's new?	Nothing new to report for this product.	Nothing new to report for this product.	Nothing new to report for this product.	
Geography	Standard geography, as well as user-defined custom geographies.	Standard geography, as well as user-defined custom geographies.	Standard geography, as well as user-defined custom geographies.	
Internet access	Not applicable.	Not applicable.	Not applicable.	
Other delivery methods	Available in a variety of output media (print, CD-R and electronic data transfer). Contact Statistics Canada's National Contact Centre at 1-800-263-1136 for more information.	Available in a variety of output media (print, CD-R and electronic data transfer). Contact Statistics Canada's National Contact Centre at 1-800-263-1136 for more information.	Available in a variety of output media (print, CD-R and electronic data transfer). Contact Statistics Canada's National Contact Centre at 1-800-263-1136 for more information.	
Availability	July 17, 2007.	March 13, 2007.	March 13, 2007.	
Price / Price range	The minimum charge for this service is CAN\$384. Cost estimates will be provided based on client specifications and on the complexity of the request.	The minimum charge for this service is CAN\$128.  Cost estimates will be provided based on client specifications and on the complexity of the request.	The minimum charge for this service is CAN\$384. Cost estimates will be provided based on client specifications and on the complexity of the request.	





#### Preview of Products and Services, 2006 Census of Agriculture: Standard products Data products Agriculture-Population linkage Farm data and farm operator data 2006 agricultural community profiles Selected historical data Major Presents data for all farm and farm operator variables for 2006 and Presents data for all farms and farm operator variables for 2006 Presents selected 2006 and historical data on socio-Presents selected historical data from 1921 through to 2001 to the census division (CD) level. (accessible by individual community name) to the census consolidated the 2006 Census of Agriculture. economic characteristics of farm operators, data on the subdivision (CCS) level plus selected 2006 Census of Population farm population, and income profiles of census farm characteristics For the census consolidated subdivision (CCS), only the data for 2006 variables. families and households. will be published. The selected community and its related census consolidated subdivision (CCS), census division (CD), census agricultural region (CAR) and province are all displayed on maps. Nothing new to report for this product. Simultaneous release of 2006 farm and farm operator data to Data presented to the census consolidated subdivision (CCS) Separate release of historical data. What's new? the census consolidated subdivision level with the 2001 farm level. and farm operator variables to the census division level. Canada, province, census agricultural region (CAR), census division Canada and province. Canada, province, territory, census agricultural region (CAR), census Canada and province. Geography division (CD) and census consolidated subdivision (CCS). (CD) and census consolidated subdivision (CCS). Available for free to all users via the Internet: Available for free to all users via the Internet: Available for free to all users via the Internet: Available for free to all users via the Internet: Other delivery Hypertext Mark-up Language (HTML) format. methods May 16, 2007. December 11, 2007. December 11, 2007. 4th quarter 2008. **A**vailability Available for free to all users via the Internet. Available for free to all users via the Internet. Available for free to all users via the Internet. Available for free to all users via the Internet. Price / Price range



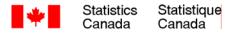








	Preview of Products and Services, 2006 Census of Agriculture: Standard products					
	Geography	products	Reference maps			
	Census agricultural regions boundary file and reference guide	Agricultural ecumene of Canada boundary file and reference guide				
Major characteristics	Provides a cartographic boundary file that delineates census agricultural regions, the sub-provincial geographic areas created for disseminating agriculture statistics.	Provides a cartographic boundary file that delineates areas of significant agricultural activity in Canada as indicated by the 2006 Census of Agriculture. This file is generalized for small-scale mapping.	The reference maps provide the geographic boundaries, codes and names for all geographic areas appearing in the data tables for the 2006 Census of Agriculture.			
What's new?	Nothing new to report for this product.	Nothing new to report for this product.	<ul> <li>Independent release of 2006 reference maps (was integrated with data products in 2001).</li> </ul>			
Geography	Canada (excluding the territories), province, census agricultural region (CAR).	Canada (excluding the territories), province, census division (CD).	Canada (excluding the territories), province, census agricultural region (CAR), census division (CD), census consolidated subdivision (CCS).			
Other delivery methods	Available for free to all users via the Internet:  MapInfo®. ArcInfo®. GML. Hypertext Mark-up Language (HTML) format (reference guide). PDF (reference guide).	Available for free to all users via the Internet:  MapInfo®. ArcInfo®. GML. Hypertext Mark-up Language (HTML) format (reference guide). PDF (reference guide).	Available for free to all users via the Internet:  Hypertext Mark-up Language (HTML) format.  PDF format.			
Availability	May 16, 2007.	2nd quarter 2008.	May 16, 2007.			
Price / Price range	Available for free to all users via the Internet.	Available for free to all users via the Internet.	Available for free to all users via the Internet.			





Preview of Products and Services, 2006 Census of Agriculture: Standard products			
	Analytical products		Services
	Canadian Agriculture at a Glance	Canadian Agriculture at a Glance — Teacher's Kit	Custom products and services
Major characteristics	Short, analytical articles on the agriculture sector accompanied by charts, tables, maps and full-colour photos.	Lessons based on the 2006 edition of <i>Canadian Agriculture at a Glance</i> .  This kit provides teachers with innovative classroom materials using the results of the 2006 Census of Agriculture. Activities are classroom-ready and require minimal preparation time.	Client-defined data combinations from the Census of Agriculture databases (subject to confidentiality).
What's new?	Articles released in an HTML format over a two year period.	Nothing new to report for this product.	Nothing new to report for this product.
Geography	All available geographic areas as analysis requires.	All available geographic areas as analysis requires.	Census of Agriculture standard geographic areas and user-defined areas.
Other delivery methods	Available for free to all users via the Internet:  Hypertext Mark-up Language (HTML) format.	Available for free to all users via the Internet:  Hypertext Mark-up Language (HTML) format.	For more information please contact Census of Agriculture user services at 1-800-465-1991 or 613-951-1090.
<b>A</b> vailability	October 26, 2007 through May 29, 2009.	1st quarter 2008 through 2nd quarter 2009.	Negotiable – dependent on release of standard products.
Price / Price range	Available for free to all users via the Internet.	Available for free to all users via the Internet.	Fee (to be determined, based on consulting time, number of geographic areas and variables, processing requirements for delivery).



