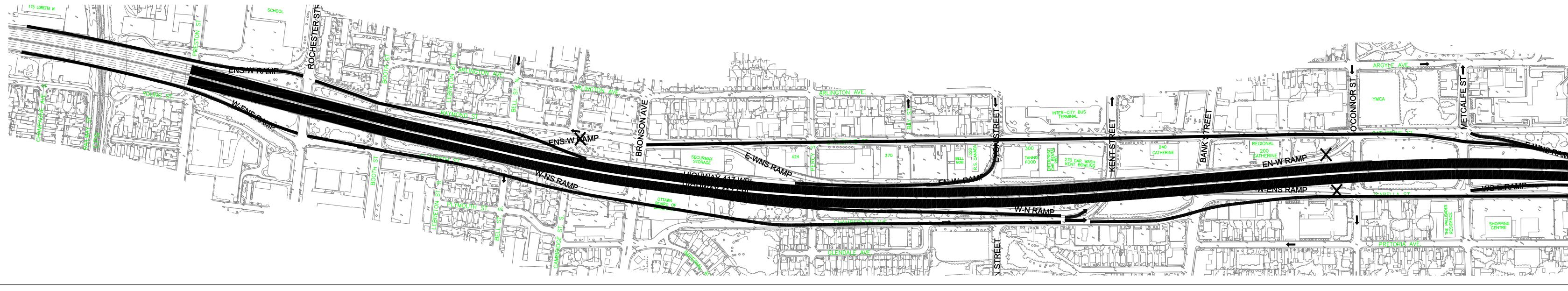
ROCHESTER ST. TO NICHOLAS ST. INTERCHANGES SHORT LISTED ALTERNATIVES SKETCHES 26-1 & 26-2

1. DO NOTHING

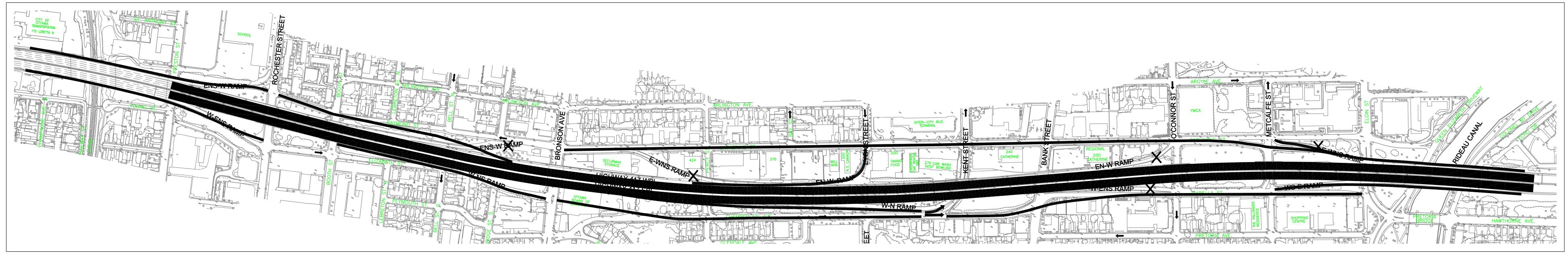
2. MINOR MODIFICATIONS

3. MAJOR MODIFICATIONS






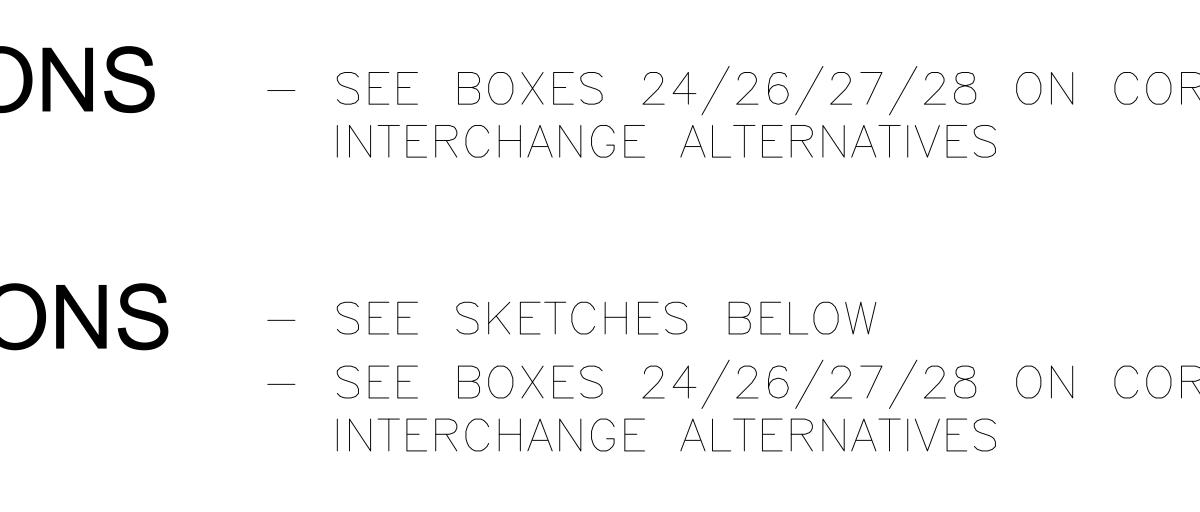
SKETCH 27-2: SEMI-CONTINUOUS SERVICE ROAD ALTERNATIVE 2: INTERCHANGE RAMPS RATIONALIZED





SCALE





- SEE BOXES 24/26/27/28 ON CORRIDOR ANALYSIS COMPOSITE PLAN FOR INDIVIDUAL

- SEE BOXES 24/26/27/28 ON CORRIDOR ANALYSIS COMPOSITE PLAN FOR INDIVIDUAL

HIGHWAY 417, FROM HIGHWAY 416 TO ANDERSON ROAD PRELIMINARY DESIGN STUDY AND ENVIRONMENTAL ASSESSMENT G.W.P. 663-93-00

